

Rediscovering an entire gold field Sandstone Gold Project Western Australia

Company Presentation



CROWN BARANGAROO, SYDNEY | 28, 29, 30 AUGUST

altometals.com.au

ASX: AME

Important Notice



Summary Information

This presentation has been prepared by Alto Metals Limited (the "Company"). This Presentation contains summary information about the Company and its activities which is current at the date of this Presentation. The information in this Presentation is of a general nature and does not purport to be complete nor does it contain all the information which a prospective investor may require in evaluating a possible investment in the Company or that would be required in a prospectus or product disclosure statement prepared in accordance with the requirements of the Corporations Act.

The historical information in this Presentation is, or is based upon, information that has been released to the Australian Securities Exchange (ASX). This Presentation should be read in conjunction with the Company's other periodic and continuous disclosure announcements lodged with the ASX, which are available at www.asx.com.au

Not an offer

This Presentation is not an offer or an invitation to acquire Shares or any other financial products and is not a prospectus, product disclosure statement or other offering document under Australian law (and will not be lodged with ASIC) or any other law. This Presentation is for information purposes only and is not an invitation or offer of securities for subscription, purchase or sale in any jurisdiction. It should not be considered as an inducement to make an invitation or offer with respect to the New Shares. No agreement to subscribe for securities in the Company will be entered into on the basis of this Presentation. This Presentation is provided on the basis that to the maximum extent permitted by law, neither the Company nor its officers, shareholders, related bodies corporate, partners, affiliates, employees, representatives and advisers make any representation or warranty (express or implied) as to the accuracy, reliability, relevance or completeness of the material contained in the document and nothing contained in the document is, or may be relied upon as a promise, representation or warranty, whether as to the past or the future. The Company hereby excludes all warranties that can be excluded by law. The information in this document does not take into account the objectives, financial situation or particular needs of any person. Nothing contained in this document constitutes investment, legal, tax or other advice.

Forward-looking statements

This document may contain certain forward-looking statements. Such statements are only predictions, based on certain assumptions and involve known and unknown risks, uncertainties and other factors, many of which are beyond the Company's control. Actual events or results may differ materially from the events or results expected or implied in any forward-looking statement. The inclusion of such statements should not be regarded as a representation, warranty or prediction with respect to the accuracy of the underlying assumptions or that any forward looking statements will be or are likely to be fulfilled. The Company undertakes no obligation to update any forward-looking statement to reflect events or circumstances after the date of this document (subject to legal disclosure requirements).

Mineral Resources

The references in this Presentation to Mineral Resource estimates for the Sandstone Gold Project were reported in accordance with Listing Rule 5.8 in the following announcements:

- a) "Significant increase in shallow gold resource at Sandstone Gold Project" dated 3 April 2023
- b) "Sandstone Mineral Resource increases to 635,000oz gold" dated 23 March2022;
- c) Indomitable: announcement titled "Maiden Gold Resource at Indomitable & Vanguard Camps, Sandstone WA" dated 25 September 2018; and
- d) Ladybird: announcement titled "Alto increases Total Mineral Resource Estimate to 290,000oz, Sandstone Gold Project" dated 11 June 2019.

The Company confirms that it is not aware of any new information or data that materially affects the information included in the previous market announcement noted above and that all material assumptions and technical parameters underpinning the Mineral Resource estimates in the previous market announcements continue to apply and have not materially changed.

Exploration Results

The references in this Presentation to Exploration Results for the Sandstone Gold Project were reported in accordance with Listing Rule 5.7 in the following announcements:

22 Jul-19, 16 Mar-20, 2 Apr-20, 22 Apr-20, 27 May-20, 29 Sep-20, 2 Oct-20, 5 Feb-21, 8 Mar-21, 13 Apr-21, 13 May-21, 2 Jun-21, 1 Jul-21, 2 Aug-21, 19 Aug-21, 25 Aug-21, 9 Sep-21, 5 Oct-21, 28 Oct-21, 4 Nov-21, 8 Dec-21, 17 Dec-21, 31 Jan-22, 14 Feb-22, 27 Apr-22, 18 May-22, 28 Jun-22, 14 Jul-22, 10-Aug-22, 31-Aug-22, 10-Oct-22, 20-Oct-22, 9 Nov-22, 24 Nov-22 20 Dec-22, 13 Feb-23, 3 April-23, 2 May-23, 18 May-23, 31 May-23, 23 Jun-23 and 4 Aug-23.

The Company confirms that it is not aware of any new information or data that materially affects the information included in the previous market announcements noted above.



Unlocking the value of an entire gold field

Sandstone Gold Project, Western Australia

- Strategic land position of +740km², over the majority of the Sandstone Greenstone Belt, East Murchison, WA
- Surrounded by multi-Moz gold deposits and producing mines
- Shallow, open-pit resource 17.6Mt @ 1.5 g/t gold for 832,000 oz
 - Optimised within A\$2,500/oz pit-shell, captures 80% of the unconstrained MRE of 23.5Mt @ 1.4 g/t gold for 1.05Moz
 - **Shallow resource** over 90% of the total ounces 150m from surface.
 - **Resources are <u>OPEN</u> at depth and along strike** with numerous high-grade intersections outside the resource
 - Excellent gold recoveries up to 98%
- Well funded + Ongoing Exploration Follow up drilling commencing shortly. Low-cost lithium exploration underway

Sandstone Gold Project has produced over 1.3 Moz gold since the 1890's Very limited drilling below 100m depth





Corporate Overview

Funded and tight register

Share price ¹	\$0.052
Shares on issue	713m
Market capitalisation (undiluted)	\$37m
Cash ²	\$5.6m
Debt	Nil
Enterprise value	\$32m
Mgt performance rights ³	24.7m
Options on issue ⁴	7.5m
Ev / pit constrained resource oz	\$38/oz



- 1. Share price based on closing price on 27 August 2023
- 2. Closing cash as per June quarterly 2023 plus subsequent \$5m Placement net of costs
- Management Performance Rights vest on 1Moz (6.4m), 1.5Moz (9m) and Feasibility Study (9m)
- 4. Unlisted management options, exercisable at \$0.07 each exp Nov-2023 (7.5M).

Board and management team with



a proven track record of discoveries and success

Mark Connelly, Non-executive Chairman

Corporate +30 years exp. Chairman of Calidus, Chesser. Previously Chairman of West African Resources and MD & CEO of Papillion acquired by B2 Gold

Matthew Bowles, Managing Director

Corporate finance / resource exec. +25 years exp. Previously Rio Tinto, EY M&A, Chief Development Gryphon Minerals

Richard Monti, Non-executive Director

Geologist, Corporate +30 years exp. Previously Anaconda Nickel, MD Azimuth

Ed Baltis, Consultant

Targeting specialist with +25 year's exp. across Africa and Australia. Previously held a number of senior exploration roles with Gold Fields Ltd and involved numerous significant discoveries including 1.3 Moz Invincible at St Ives.

Barry Bourne, Consultant

Senior geophysicist/geologist with +25 year's exploration experience across various minerals in Africa, Australasia, Americas and Europe. Has previously held a number of senior executive technical roles incl. 12 years with Barrick.



Broker Coverage







2023 Updated MRE Highlights

A robust, open-pit gold resource that remains open along strike and at depth



Total Indicated & Inferred Open-Pit Gold Resource

> 832koz @ 1.5 g/t gold

Optimised and Pit constrained A\$2,500/oz using a 0.5 g/t cut off

Unconstrained MRE

1.05_{Moz} @ 1.4 g/t gold

Total Resources incl. classified material outside the optimized pit-shells Using a 0.5 g/t cut off Shallow Mineral Resources Open from surface

90% of the MRE is within top 150m

Resource are OPEN along strike and untested at depth.

Major Gold Corridor

+20km

Numerous deposits and targets hosted with a major NW/SE trending corridor

Excellent Metallurgy

up to 98%

Avg. 93% across oxide and transitional

Dominant Landholding over an historic gold field

over 740 km²

Covers the majority of the Sandstone Greenstone which hosts multiple historic mines and a plethora of targets

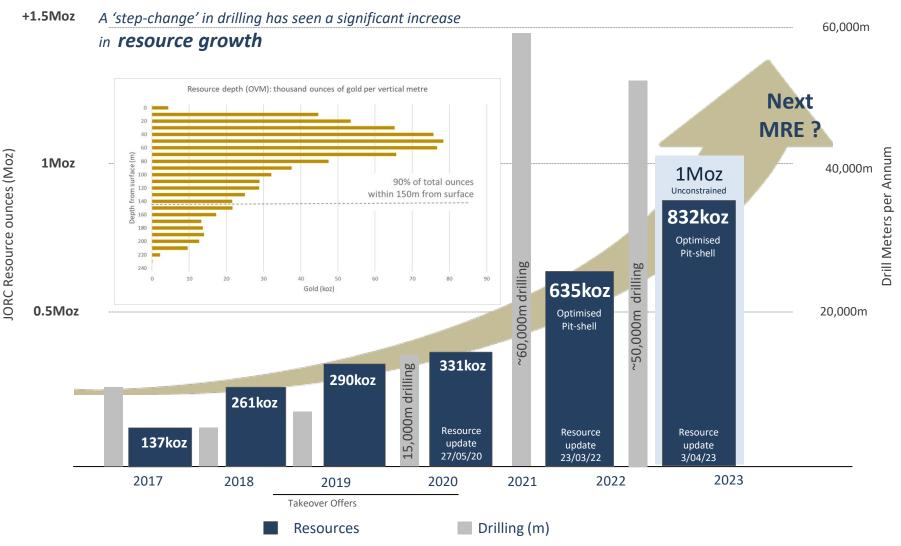
1. Refer to ASX Announcement 3 April 2023 (MRE)

2. Refer to ASX Announcements 23 March 2022 and 2 October 2020 (Metallurgy)

A Growing Shallow Gold Resource



Drilling focused on adding quality shallow ounces - depth potential yet to be tested...



Recent Exploration Highlights

Outstanding start to our 2023 program, delivering the highest grade results to date from Indomitable and continuing to build on the excellent results delivered on 2022



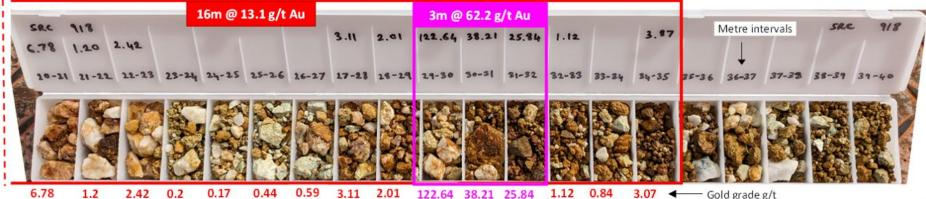
2

Near surface, high-grade oxide results Indomitable - hosted within a 20km gold corridor

- o 16m @ 13.1 g/t gold fr 19m, incl 3m @ 62.2 g/t gold fr 29m, incl 1m @ 122.6 g/t gold fr 29m (SRC918)
- o 16m @ 7.2 g/t gold from 65m, incl. 4m @ 24.2 g/t gold from 74m (SRC928)
- o 25m @ 7.5 g/t gold from 41m, incl 6m @ 22.3 g/t gold from 56m (SRC853)
- o 80m @ 1.6 g/t gold from 21m, incl 10m @ 5.2 g/t gold from 43m (SRC808)
- o 15m @ 2.8 g/t gold from 44m, incl 3m @ 12.4 g/t gold from 45m (SRC826)
- Continuity of thick, high-grade gold at +3km Lords granodiorite
 - o 67m @ 2.3 g/t gold from 172m, incl. 6m @ 5.4 g/t gold from 179m (SRC576)
 - 45m @ 3.2 g/t gold from 161m, incl. 5m @ 17.0 g/t gold from 162m (SRC432)
 - o 91m @ 2.8 g/t gold from 56m, incl. 27m @ 5.1 g/t gold from 72m (SRC257)



Above image: VG is RC chip from SRC918 from 29-30m interval assaying 122.6g/t gold (10x mag.)



Above image: SRC918 chip tray from 20m – 40m showing 15 of the individual metre intervals that returned 16m at 13.1 g/t from 19m gold including the three metre intervals that returned 3m @ 62.2 g/t gold from 30m. Refer to ASX Announcement 2 May 2023.



Located in a world class gold address



Surrounded by multi-million ounce gold deposits and operating mines



Western Australia – one of the best mining jurisdictions

Rated #2 in Fraser Institute
 2022 World Mining Investment
 Attractiveness Index

Major orogenic gold field

- +740km² Greenstone Belt
- 100% tenement ownership
- Granted Mining Leases
- Historical Production +1.3Moz

Excellent infrastructure

- Sealed highway to project
- Mobile coverage
- Local airstrip
- NGI interconnecting gas pipeline (under construction)



An Underexplored Greenstone Belt

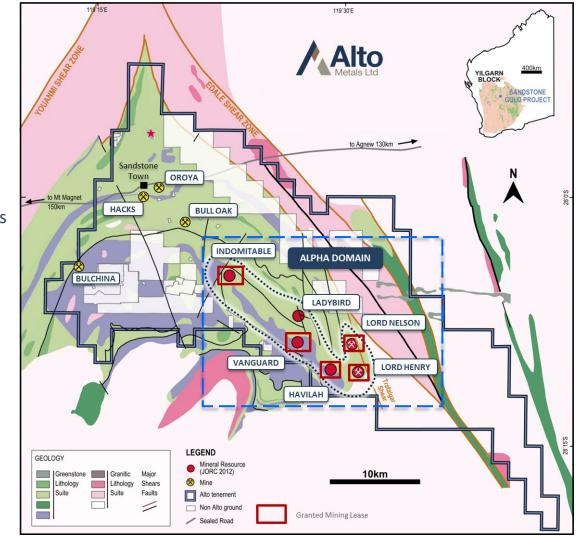
Dominant +740km² over the majority of the Sandstone Greenstone Belt, Western Australia

Sandstone Greenstone Belt

- Located between the major Edale and Youanmi Shear Zones
- Greenstones and major structural systems are highly prospective
- Previous exploration focused on oxide material
- Multiple historic pits and drill targets

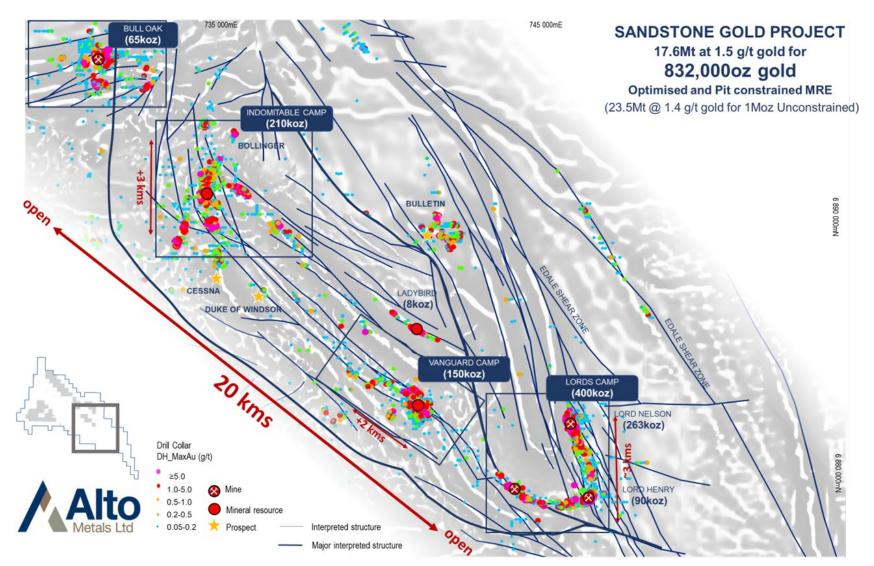
Alto's Focused Exploration Strategy – Alpha Domain

- 20km long gold corridor
- Hosts current resource
- Resources are open
- Granted mining leases
- Focus on extensions of known gold mineralisation



Alpha Domain – 20km long gold corridor

A large NW trending corridor hosting multiple regional gold deposits and targets



Lords Camp



A 3km long granodiorite hosting two historic, shallow, high-grade oxide mines

Lord Nelson mineralisation below the pit

- 67m @ 2.3 g/t gold from 172m
- 48m @ 3.4 g/t gold from 214m
- 45m @ 3.2 g/t gold from 161m
- 36m @ 2.0 g/t gold from 203m
- 16m @ 5.2 g/t gold from 240m
- 17m @ 3.5 g/t gold from 200m

Orion lode - 200m south of Lord Nelson

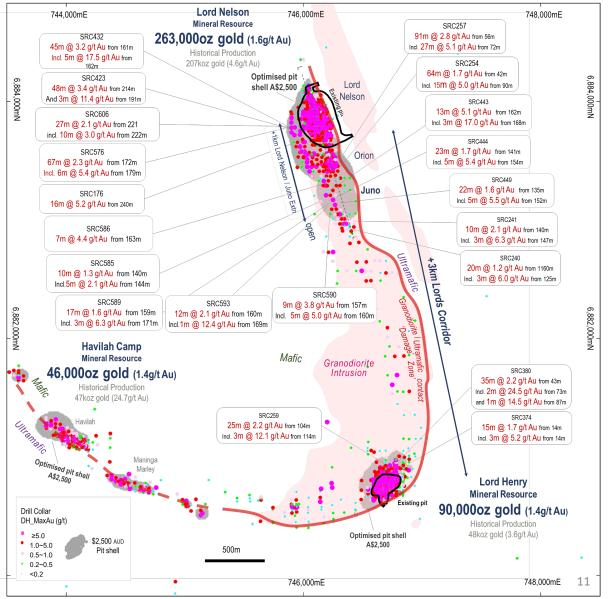
- 91m @ 2.8 g/t gold from 56m
- 64m @ 1.7 g/t gold from 44m
- 29m @ 3.5 g/t gold from 49m

Juno lode - 400m south of Lord Nelson

- 13m @ 5.1 g/t gold from 162m
- 23m @ 1.7 g/t gold from 141m
- 22m @ 1.6 g/t gold from 135m

Central Zone

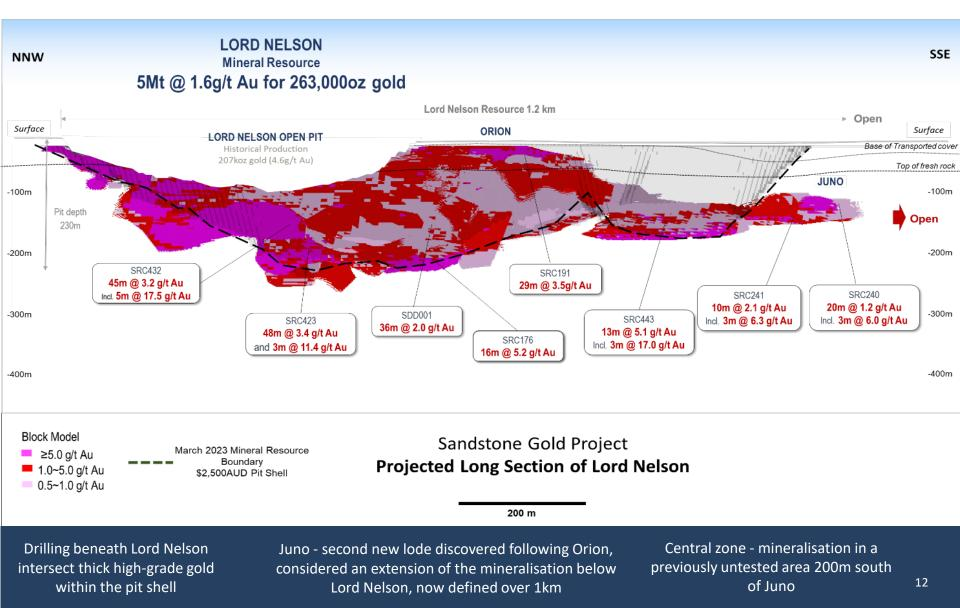
• 20m @ 1.2 g/t gold from 116m



Lord Nelson continues to grow...







Shallow, high-grade gold from Vanguard



A priority regional target, with mineralisation defined over 2 kilometres

- Located 5kms west of the Lords
- Major NW trending structure defined over
 2km and remains open

Recent results include:

- 11m @ 15.3 g/t gold from 40m,
 incl. 1m @ 147.2 g/t gold from 42m (SRC286)
- 30m @ 3.0 g/t gold from 87m,
 incl. 1m @ 18.3 g/t gold from 107.2m (SDD015)
- 2m @ 20.8 g/t gold from 102m (SRC2480)


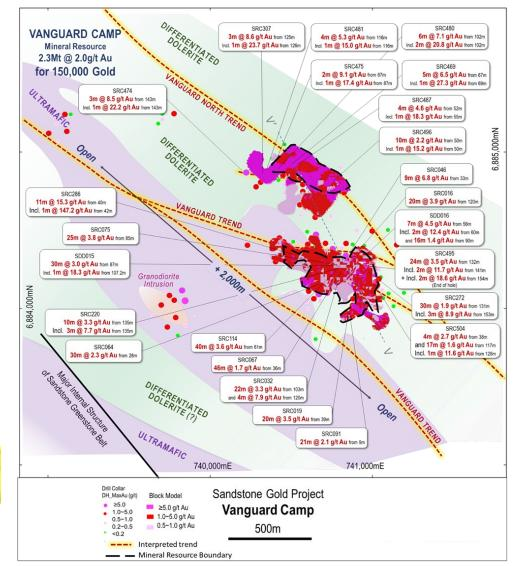


Figure A. Diamond core from SDD015 from 105.95m to 109.59m with visible gold at 107.4m in HQ (63mm diameter). SDD0015 intersected a quartz-rich laminated shear vein from 107.3m to 109.2m, within a broad 28m wide zone of extensional quartz veins, with distinct haloes of coarse-grained pyrite, from 88.5m to 116.5m, Overall intercept assayed 30m @ 3.0 g/t gold, incl. 1m @ 18.3 g/t gold from 107m

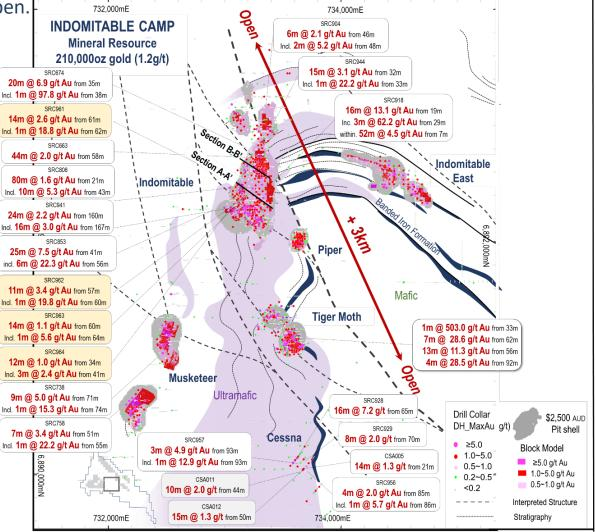


Indomitable – a large and growing gold system



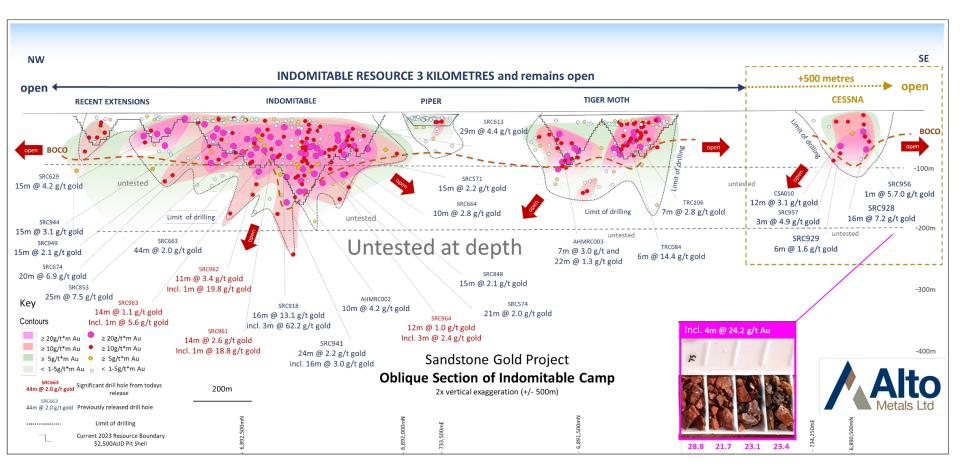
Defined over +3kms and remains open.

- Updated Mineral Resource Estimate
 5.4Mt @ 1.2g/t gold for 210,000oz
- +3 km long x 1 km wide gold trend within a larger +20 km gold corridor
- Major NW trending structure, <u>open</u> from surface and down plunge
- Recent drill results incl.
 - 16m @ 13.1 g/t gold from 19m
 - 16m @ 7.2 g/t gold from 65m
 - 25m @ 7.5 g/t gold from 41m
 - 80m @ 1.6 g/t gold from 21m
 - 13m @ 4.6 g/t gold from 24m
 - 15m @ 4.2 g/t gold from 30m
 - 44m @ 2.0 g/t gold from 58m
 - 29m @ 4.4 g/t gold from 29m



Indomitable – a significant oxide footprint

Wide spread near-surface gold mineralisation is a strong indication of the potential at depth



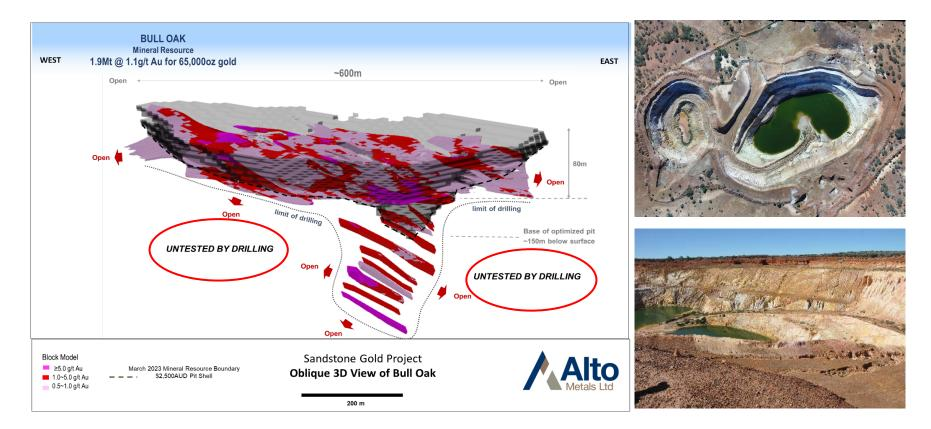
"Indomitable has a very large oxide footprint, which is often the key to finding much larger high-grade gold deposits at depth"

Bull Oak Mine – Another Lord?



Multiple stacked lodes within a granodiorite

- Mineral Resource Estimate 1.9Mt @ 1.1g/t gold for 65,000oz remains open
- Most recent drill hole returned 260m @ 0.4 g/t gold from 36m

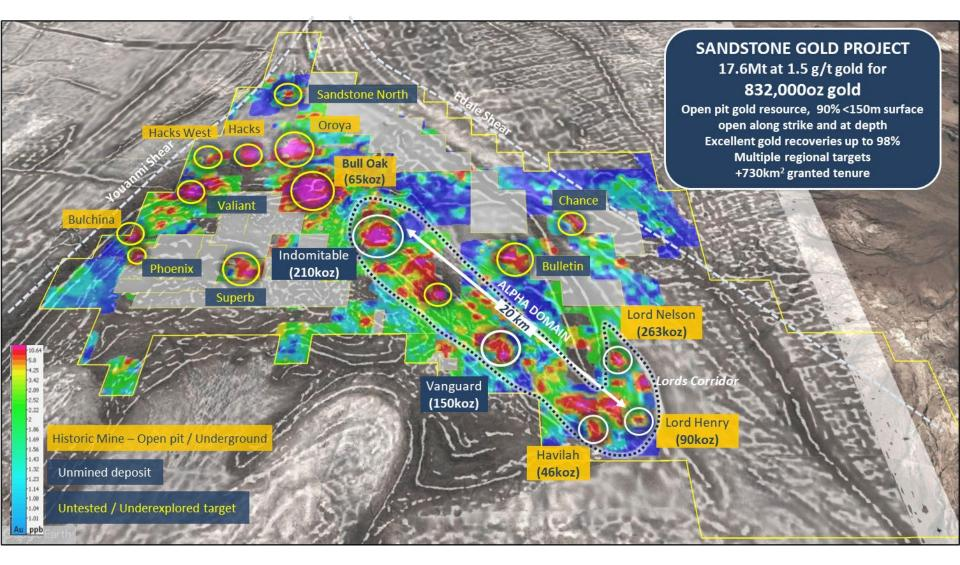


The style of mineralisation at Bull Oak appears to be similar to that observed at Lord Henry, with multiple stacked lodes within the granodiorite.

Multiple regional targets, remain to be tested

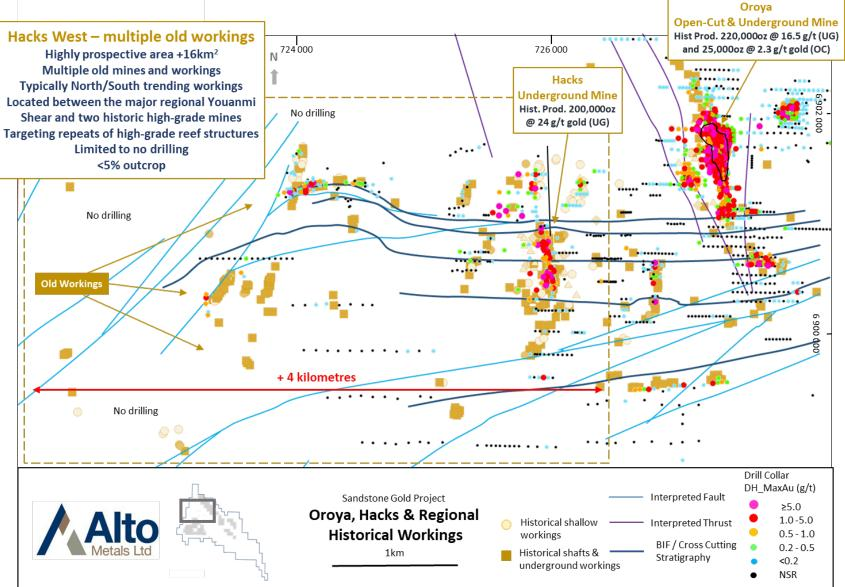


Significant pipeline of untested/underexplored targets outside the Alpha Domain



Historic Oroya and Hacks Mines & near mine targets

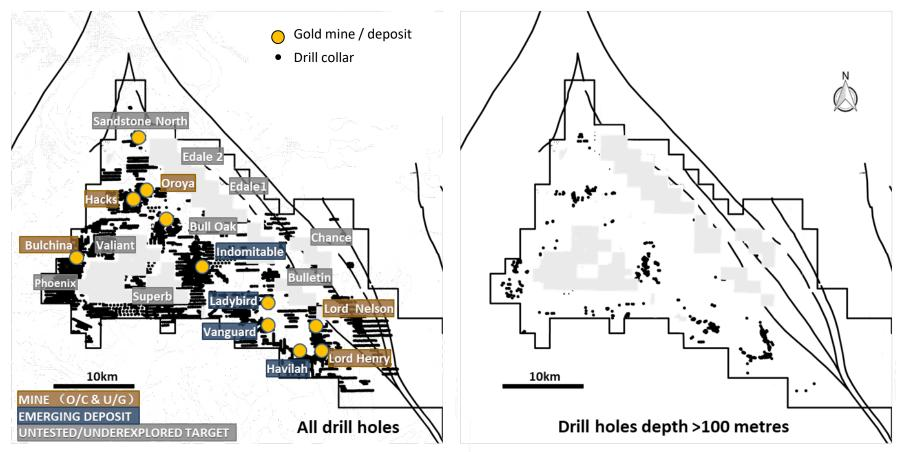
Together produced over 400,000oz @ +20 g/t



Historical drilling just scratched the surface...



Majority of historical drilling was less than 100m depth



- Historical drilling (pre 2010) average drill depth
- RAB/AC = 36 metres
- RC = 41 metres

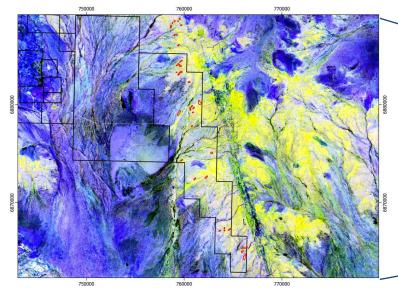
Lithium Exploration

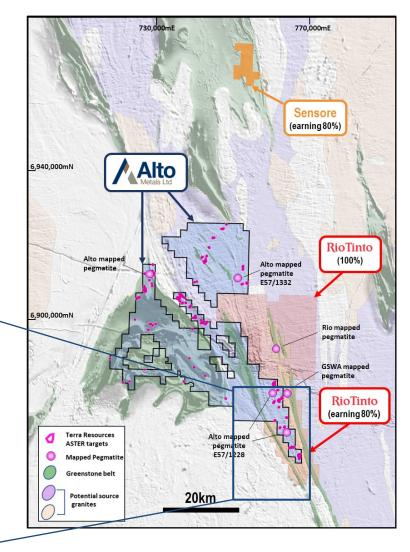


Regional review outlines several lithium targets coincident with mapped pegmatites.

Low-cost regional exploration work undertaken by Alto has highlighted the lithium prospectivity and identified numerous lithium pegmatite targets, includes:

- High-resolution satellite imagery and multi spectral analysis has identified several lithium pegmatite targets at the Sandstone Project
- Field work has **identified outcropping pegmatites** spatially coincident to several of the targets located on the eastern flank of the project area **Further field mapping and sampling is ongoing**.
- Planning is underway for an infill soil geochemistry program and assays are currently pending for selected rock chip samples.
- No previous lithium exploration work ever been undertaken at the Sandstone Project





ASTER imagery identified and ranked targets (red) over E57/1228

Driving further growth & discoveries in 2023

A continued focus on drilling to unlock the potential value at Sandstone



"Our major drilling program for CY2023 is continuing to deliver as look to further grow our resource footprint and test high grade targets at depth"



Investment Summary



Advanced Gold Explorer in Western Australia. a Tier One Mining Jurisdiction.



Dominant land position +740km² over a historic WA gold field Historic production of over 1.3Moz.



Large and growing optimised gold resource of 832koz. Resources are open and defined along a 20km gold corridor.



Underexplored: Significant discovery potential remains. Limited drilling >100m depth and multiple regional targets.



Well funded and ongoing news flow

Alto offers exposure to the significant exploration and growth potential of an underexplored Archean greenstone belt



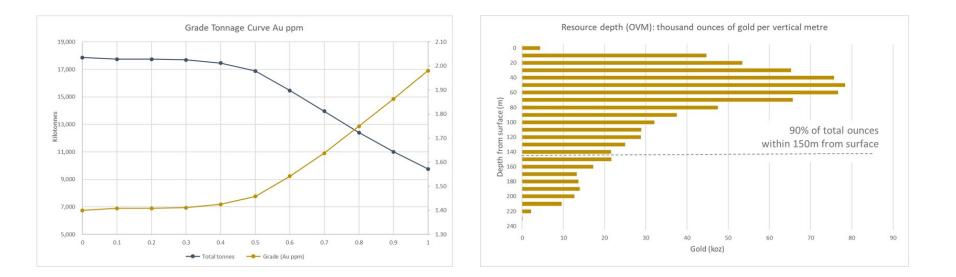
Interim Resource Update – April 2023



Optimised, pit-shell constrained MRE

Mineral Resource Estimate for the Sandstone Gold Project as at April 2023								
Classification	Cut-off grade (g/t gold)	Tonnes (Mt)	Grade (g/t gold)	Contained gold (koz)				
Total Indicated	0.5	4.3	1.6	226				
Total Inferred	0.5	13.3	1.4	606				
TOTAL	0.5	17.6	1.5	832				

Updated Mineral Resources reported at a cut-off grade of 0.5 g/t gold within the optimised pit-shell. Minor discrepancies may occur due to rounding of significant figures.



Interim Resource Update – April 2023



Optimised, pit-shell constrained MRE

Mineral Resource Estimate for the Sandstone Project - April 2023										
		Indicated			Inferred			TOTAL		
	Tonnes	Grade	Gold Ounces	Tonnes	Grade	Gold Ounces	Tonnes	Grade	Gold Ounces	
Prospect	Cut-Off	(Mt)	(g/t)	(koz)	(Mt)	(g/t)	(koz)	(Mt)	(g/t)	(koz)
Lord Nelson	0.5	1.5	2.1	100	3.5	1.4	163	5.0	1.6	263
Lord Henry	0.5	1.6	1.5	77	0.3	1.2	13	1.9	1.4	90
Havilah Camp	0.5				1.0	1.5	46	1.0	1.5	46
Vanguard Camp	0.5	0.4	2.0	26	1.9	1.6	124	2.3	2.0	150
Indomitable Camp	0.5	0.8	0.9	23	4.6	1.1	187	5.4	1.2	210
Bull Oak	0.5				1.9	1.1	65	1.9	1.1	65
Ladybird	0.5				0.1	1.9	8	0.1	1.9	8
Total		4.3	1.6	226	13.3	1.4	606	17.6	1.5	832

Updated Mineral Resources reported at a cut-off grade of 0.5 g/t gold and are constrained within a A\$2,500/oz optimised pit shells based on mining parameters and operating costs typical for Australian open pit extraction deposits of a similar scale and geology. Mineral Resources for Lord Henry, Vanguard Camp, Havilah Camp, Piper, Tiger Moth and Ladybird deposits have not been updated. Minor discrepancies may occur due to rounding of appropriate significant figures.

The references in this presentation to Mineral Resource estimates for the Sandstone Gold Project were reported in accordance with Listing Rule 5.8 in the following announcements:

(a): Lord Nelson, Indomitable Camp, Bull Oak: announcement titled: "Significant increase in shallow gold resources at Sandstone Gold Project" 3 Apr 2023;

(b): Indomitable & Vanguard Camp: announcement titled: "Maiden Gold Resource at Indomitable & Vanguard Camps, Sandstone WA" 25 Sep 2018;

(c): Havilah & Ladybird: announcement titled: "Alto increases Total Mineral Resource Estimate to 290,000oz, Sandstone Gold Project" 11 June 2019; and

(d): Lord Henry, Lord Nelson, Vanguard Camp & Havilah Camp: announcement titled: "Sandstone Mineral Resource increased to 635,000oz of gold" 23 March 2022.

The Company confirms that it is not aware of any new information or data that materially affects the information included in the previous market announcement noted above and that all material assumptions and technical parameters underpinning the Mineral Resource estimates in the previous market announcement continue to apply and have not materially changed.

Unconstrained MRE

Unconstrained classified material for the Sandstone Project by deposit - April 2023										
		Indicated			Inferred			TOTAL		
Prospect	Cut-Off	Tonnes (Mt)	Grade (g/t)	Gold Ounces (koz)	Tonnes (Mt)	Grade (g/t)	Gold Ounces (koz)	Tonnes (Mt)	Grade (g/t)	Gold Ounces (koz)
Lord Nelson	0.5	1.5	2.1	100	4.1	1.4	191	5.6	1.6	291
Lord Henry	0.5	1.6	1.5	78	0.6	1.1	20	2.2	1.4	98
Havilah Camp	0.5				1.2	1.3	54	1.2	1.3	54
Vanguard Camp	0.5	0.4	2.0	26	3.4	1.4	191	3.8	1.5	217
Indomitable Camp	0.5	0.8	0.9	23	7.3	0.9	265	8.1	0.9	288
Bull Oak	0.5				2.5	1.1	90	2.5	1.1	90
Ladybird	0.5				0.1	1.9	8	0.1	1.9	8
Total		4.3	1.6	227	19.2	1.3	819	23.5	1.4	1,046

Reported at a cut-off grade of 0.5 g/t gold. Mineral Resources for Lord Henry, Vanguard Camp, Havilah Camp, Piper, Tiger Moth and Ladybird deposits have not been updated. Minor discrepancies may occur due to rounding of appropriate significant figures.





A WEST AUSTRALIAN ADVANCED GOLD EXPLORER IN A HISTORIC GOLD FIELD

Level 2, 12-14 Thelma Street, West Perth WA | T: +61 8 9381 2808 E: admin@altometals.com.au | W: altometals.com.au



Follow us @altometalsItd

ASX: AME