# BLAZE Minerals Limited ABN 15 074 728 019

#### ASX:BLZ

#### **JULY 2023**

# North Spirit Lithium Project Electric Avenue, Ontario

Lithium

#### Disclaimer





This presentation has been prepared by Blaze Minerals Limited ("Company"). It does not purport to contain all the information that a prospective investor may require in connection with any potential investment in the Company. You should not treat the contents of this presentation, or any information provided in connection with it, as financial advice, financial product advice or advice relating to legal, taxation or investment matters.

No representation or warranty (whether express or implied) is made by the Company or any of its officers, advisers, agents or employees as to the accuracy, completeness or reasonableness of the information, statements, opinions or matters (express or implied) arising out of, contained in or derived from this presentation or provided in connection with it, or any omission from this presentation, nor as to the attainability of any estimates, forecasts or projections set out in this presentation.

This presentation is provided expressly on the basis that you will carry out your own independent inquiries into the matters contained in the presentation and make your own independent decisions about the affairs, financial position or prospects of the Company. The Company reserves the right to update, amend or supplement the information at any time in its absolute discretion (without incurring any obligation to do so). Neither the Company, nor its related bodies corporate, officers, their advisers, agents and employees accept any responsibility or liability to you or to any other person or entity arising out of this presentation including pursuant to the general law (whether for negligence, under statute or otherwise), or under the Australian Securities and Investments Commission Act 2001, Corporations Act 2001, Competition and Consumer Act 2010 or any corresponding provision of any Australian state or territory legislation (or the law of any similar legislation in any other jurisdiction), or similar provision under any applicable law. Any such responsibility or liability is, to the maximum extent permitted by law, expressly disclaimed and excluded.

Nothing in this material should be construed as either an offer to sell or a solicitation of an offer to buy or sell securities. It does not include all available information and should not be used in isolation as a basis to invest in the Company.

#### **Future matters**

This presentation contains reference to certain intentions, expectations, future plans, strategy and prospects of the Company. Those intentions, expectations, future plans, strategy and prospects may or may not be achieved. They are based on certain assumptions, which may not be met or on which views may differ and may be affected by known and unknown risks. The performance and operations of the Company may be influenced by a number of factors, many of which are outside the control of the Company. No representation or warranty, express or implied, is made by the Company, or any of its directors, officers, employees, advisers or agents that any intentions, expectations or plans will be achieved either totally or partially or that any particular rate of return will be achieved.

Given the risks and uncertainties that may cause the Company's actual future results, performance or achievements to be materially different from those expected, planned or intended, recipients should not place undue reliance on these intentions, expectations, future plans, strategy and prospects. The Company does not warrant or represent that the actual results, performance or achievements will be as expected, planned or intended.

#### **Competent Person's Statement**

The information in this announcement that relates to Exploration Results is based on and fairly represents information and supporting documentation prepared by Mr Simon Coxhell. Mr Coxhell is a technical director for Blaze and a member of the Australian Institute of Mining and Metallurgy. Mr Coxhell has sufficient experience relevant to the styles of mineralisation and types of deposits which are covered in this announcement and to the activity which they are undertaking to qualify as a Competent Person as defined in the 2012 edition of the 'Australasian Code for Reporting of Exploration Results, Mineral Resources and Ore Reserves' ("JORC Code"). Mr Coxhell consents to the inclusion in this announcement of the matters based on his information in the form and context in which it appears.

#### CORPORATE OVERVIEW



Enterprise Value (At \$0.02)	~\$10,200,000
Cash	\$2,300,000
Market Cap (At \$0.02)	\$12,571,165
Options ("BLZOB") Quoted options exercisable at \$0.05 on or before 31 May 2024	362,500,000
Current Issued Capital (1)	628,558,246

Notes:

1.Excluding any future anniversary milestones as part of transaction with vendors.

#### MAJOR SHAREHOLDERS

- 1 SUNSET CAPITAL MANAGEMENT PTY LTD 9.6%
- 2 EXIRO MINERALS CORPORATION 8.8%
- 3 GREAT SOUTHERN FLOUR MILLS PTY LTD 5.4%
- 4 RIMOYNE PTY LTD 3.9%
- 5 MR GAVIN JEREMY DUNHILL 3.5%

#### **BOARD AND MANAGEMENT**





**David Prentice** Non-Exec Chairman

David is a senior resources executive with 30 years domestic and international corporate finance and executive management experience. David is also currently Managing Director of Brookside Energy Limited and Chairman of Noronex Limited, and Black Mesa Energy, LLC.



Simon Coxhell Managing Director

Simon is an experienced geologist with over 35 years of experience exploring and developing a range of projects. He was previously MD of Echo Resources which under his leadership grew from an \$8M market capitalisation to \$244M, under a takeover by Northern Star Resources.



Mathew Walker Corporate Director

Mr. Walker is a businessman and founder of numerous public and private enterprises. Specialising in the natural resources sector, Mr. Walker has served as Chairman or Managing Director of public enterprises with operations in Australia, Africa, Europe, Central Asia, North America and South America.



**Steve Samuel** Company Secretary

Mr Samuel is a Chartered Accountant who commenced his career at a large international accounting firm and has since been involved with a number of mineral exploration companies operating in the resources sector, based in Australia.

#### TRANSACTION DETAILS



Corporate Advisor



**BLAZE** Minerals Limited

• Initial Consideration Paid

(i) CAD\$50,000 in cash upon execution
(ii) within 5 business days of the completion of DD
(A) CAD\$50,000 in cash & (B)55,000,000 FPO shares@ \$0.01

• First Anniversary Consideration:

(i) CAD\$200,000 in cash (ii) CAD\$500,000 FPO BLZ @ 20 Day VWAP

• <u>Second Anniversary Consideration:</u> (i) CAD\$200,000 in cash (ii) CAD\$750,000 FPO BLZ @ 20 Day VWAP

• <u>Third Anniversary Consideration:</u> (i) CAD\$250,000 in cash (ii) CAD\$1,000,000 FPO BLZ @ 20 Day VWAP

• Fourth Anniversary Consideration: (i) CAD\$500,000 in cash (ii) CAD\$2,250,000 FPO BLZ @ 20 Day VWAP

• <u>Scoping Study Milestone:</u> (i) CAD\$500,000 in cash (ii) CAD\$500,000 FPO BLZ @ 20 Day VWAP

• <u>Feasability Study Milestone Consideration:</u> (i) CAD\$1,000,000 in cash

(ii) CAD\$1,000,000 FPO BLZ @ 20 Day VWAP

• Net Smelter Royalty of 2%

## VENDORS & IN COUNTRY GEOLOGY TEAM









- The next generation of high-grade long-lived Tier 1 mineral discoveries requires early-stage greenfields exploration; and
- Historical exploration data contains valuable geoscientific information that is generally neglected and overlooked.
- Identify high-quality mineral exploration opportunities;
- Retain passive minority exposure to discovery upside on a growing
- Structure alliances with funding partners; and portfolio of projects.

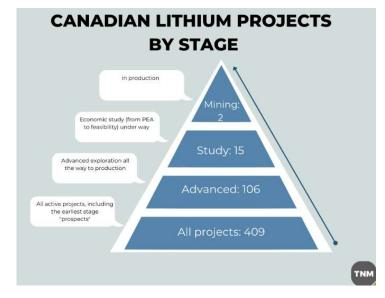


- Build the largest proprietary collection of exploration data;
- Develop software and processes to unlock the value of this data; and
- Identify Tier 1 and Tier 2 discovery opportunities.



## LEADING THE NORTH AMERICAN EV TRANSITION





"The government is committed to making Canada the global supplier of choice for sustainably and responsibly sourced critical minerals, from exploration and extraction, to manufacturing and recycling, while also fostering mutually beneficial relationships between industry and Indigenous peoples," said Wilkinson in a news release Monday.

"Through the recently released critical minerals strategy, we are supporting responsible and sustainable critical mineral development, to create good jobs, lower emissions, and build the low-carbon economy."

Jonathan Wilkinson. Minister of Natural Resources Source: https://globalnews.ca/news/9412972/justin-trudeau-saskatoon-plant-visit/



April 21 - Canada and Volkswagen <u>(VOWG p.DE)</u> on Friday together committed more than C\$20 billion (\$14.8 billion) for a battery gigafactory in St. Thomas, Ontario, the biggest single investment ever in the country's electric-vehicle supply chain. (Reuters)



## NORTH SPIRIT PROJECT

#### • Property

- 100% owned
- 1,827 cell claims
- 36,510 Ha

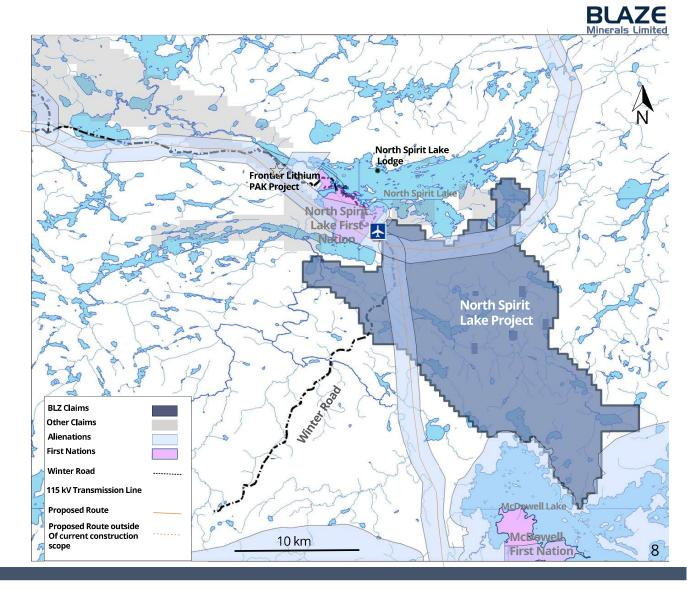
#### Access and Infrastructure

- Wataynikaneyap Power Project
  - 115kV Transmission Line
- Commercial Airport (Bear Skin Airlines)
- Winter Road Access
- North Spirit Lake lodge

#### • Indigenous Traditional Territories

- Keewaytinook Okimakanak Council
  - North Spirit Lake First NationMcDowell First Nation

  - Deer Lake Frist Nation



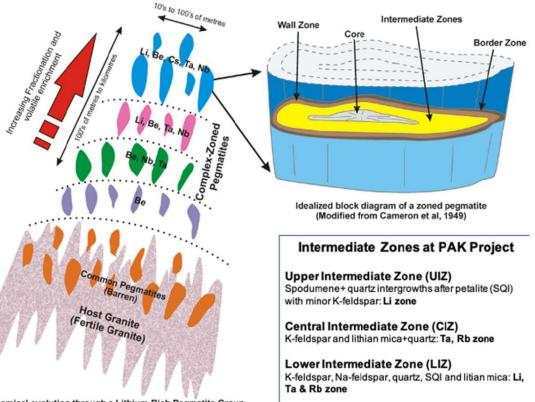
#### FERTILE GRANITE



Fertile granites and their pegmatite products tend to occur in the roots of orogeny belts formed by the collision of plate margins where erosion has revealed rocks formed at a depth of about 6 km. The fertile granites are apt to occur within linear belts of metasedimentary and metavolcanic rocks along faults, boundaries between major rock units, and other structural zones of weakness.

#### At North Spirit Lake

- S- Type plutonic rocks of the peraluminous suite are restricted to a stocks and dikes in greenstone belts and a series of elongate units at margins of the North Spirit Lake greenstone belt.
- The peraluminous rocks are coarse to pegmatitic, white and variably massive to foliated and mylonitic and one or both of biotite and muscovite may be present.
- Accessory minerals include garnet, tourmaline, cordierite and sillimanite.
- Pegmatite dikes of two-mica granite in the can be mineralized with tourmaline, beryl, spodumene and holmquistite.



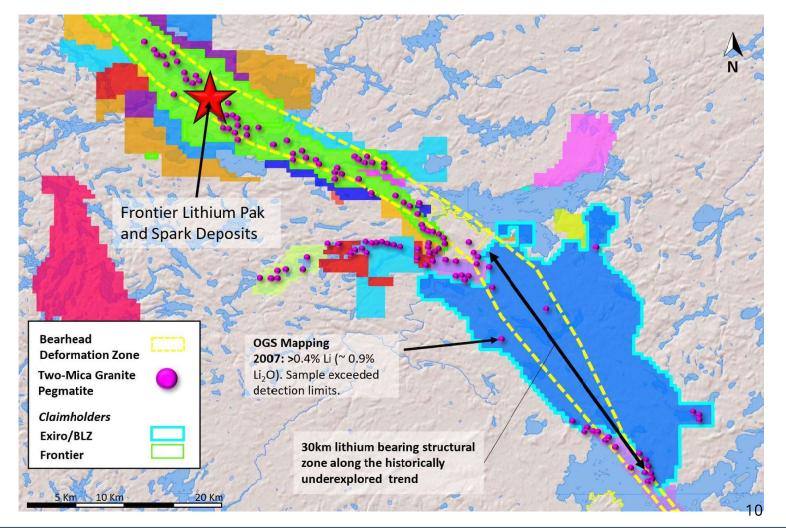
Chemical evolution through a Lithium-Rich Pegmatite Group (Modified from Trueman and Cerny, 1982)

### ELECTRIC AVENUE, ONTARIO



- Located 30km from Frontier Lithium's Deposits.
- Measured and Indicated Resources of:
  - Pak: 9.9 Mt @2% LiO2
  - Spark: 18.8 Mt @1.52% Li2O
     Indicated & 29.7 Mt,
     @1.34% Li2O Inferred.
  - 398.25 metres of pegmatite averaging 1.88% Li20.
- Targeting two-mica granite pegmatites defined in regional OGS mapping.
- Same pegmatites on Blaze property.
- Additional staking completed recently to capture more of the known occurrences.

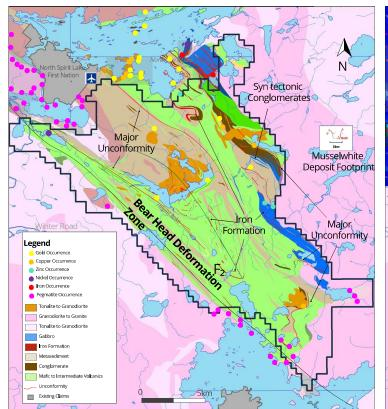
Source: https://www.frontierlithium.com/

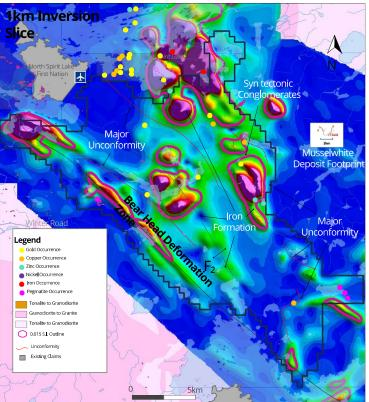


#### BEAR HEAD DEFORMATION ZONE



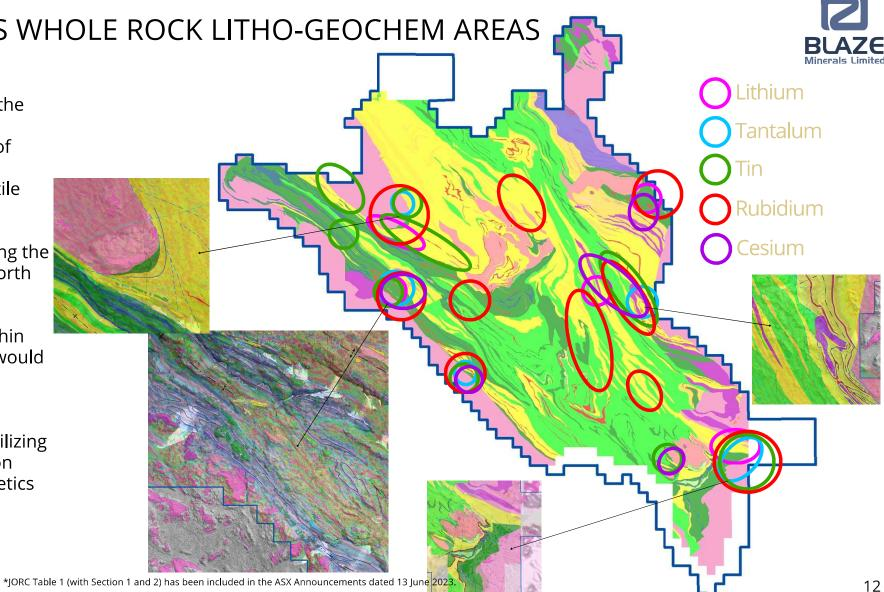
- A major 1st order crustalscale structure extending over 400 km that cuts through the property.
- Host to several historic gold and more recent lithium deposits.
- Mineralization localized within greenstone sequences along 2nd and 3rd order shears.





#### ANOMALOUS WHOLE ROCK LITHO-GEOCHEM AREAS

- Whole rock analysis of the litho-geochemical data reveals multiple areas of fractionation and enrichment in key volatile elements.
- These largely occur along the outer margins of the North Spirit Lake Greenstone Assemblage.
- A targeted initiative within several of these areas would be an efficient initial approach.
- Several areas could be tested rather quickly utilizing the recent interpretation alongside recent magnetics and Lidar data.



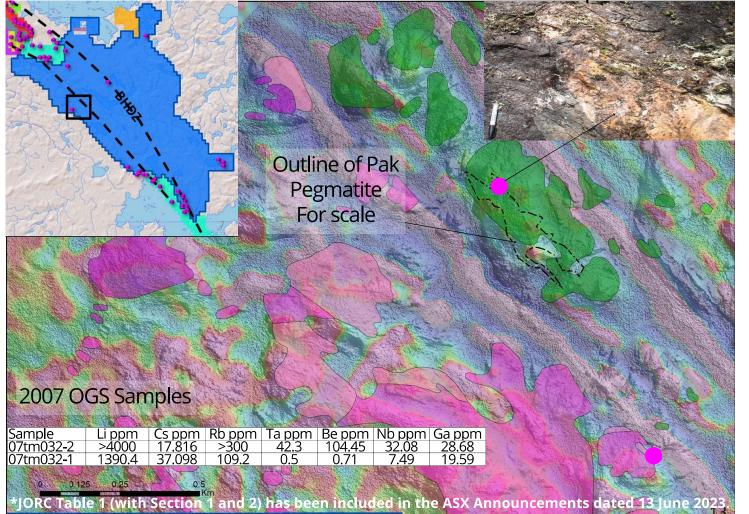
#### EARLY TARGETS

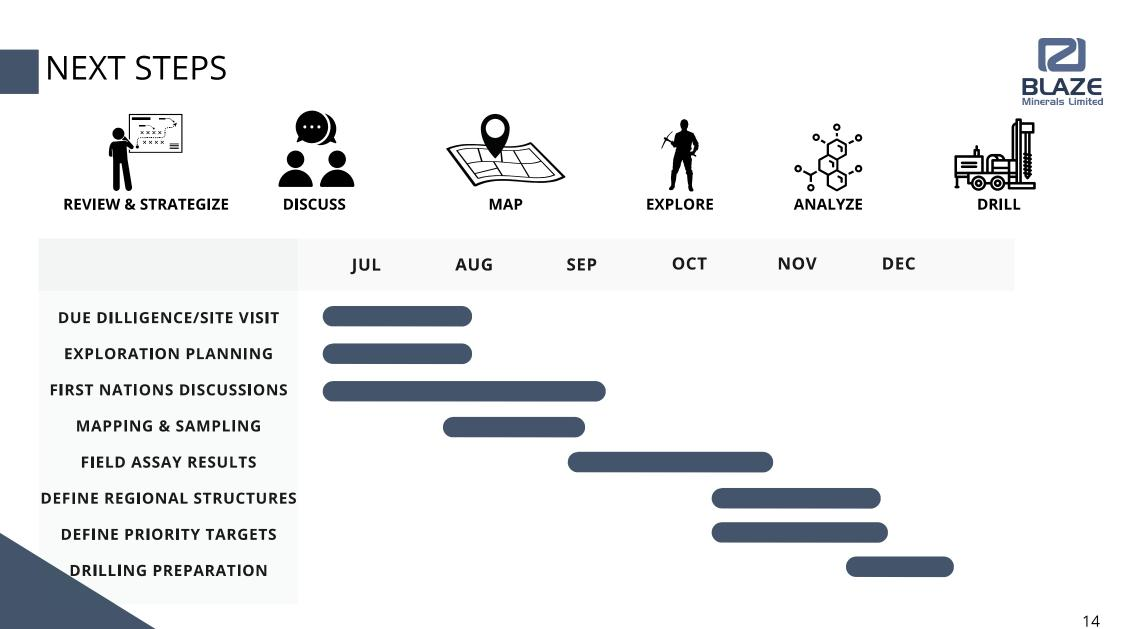


2001 (HLM): Pak Assay Numbers when working on outer wall zone

Sample	Li ppm	Cs ppm	Rb ppm	Ta ppm	Be ppm	Nb ppm	Ga ppm
M752508	5910	1110	4940	148	946	108	52
M752509	2470	700	6040	213	88	90	27
M752510	4900	691	5490	56	420	77	32
M752511	5670	1110	5070	181	541	119	52
M752512	8280	1080	5070	131	513	114	48
M761800	2080	779	8520	100	30	116	35
M761801	4340	880	7520	619	163	157	45
M761802	3180	772	8260	176	108	120	43
M761803	4810	903	440	123	254	86	31
M761804	2190	729	6000	102	83	99	33
M761805	731	698	9210	41	29	102	22
M761806	3980	882	5720	174	113	121	40

Source: Frontier Lithium 2001 Sampling & Assaying Exploration Program








Mathew Walker Corporate Director



info@blazelimited.com.au



https://www.blazelimited.com.au/



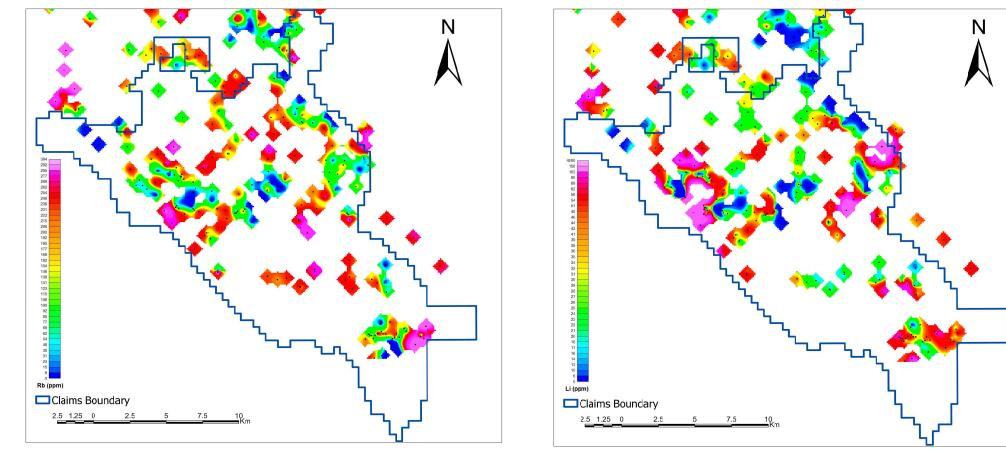
#### APPENDICIES



#### ASX Release Reference

This report contains information extracted from reports cited herein. These are available to view on the website, www.blazelimited.com.au The Company confirms that it is not aware of any new information or data that materially affects the information included in the original market announcements.

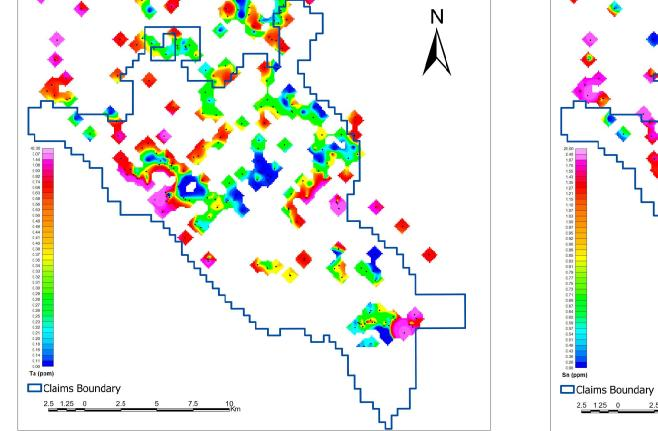




Rubidium

Lithium





Ν 2.5 5 7.5 10

Tantalum

Tin



Sample	Year	Easting	Northing Project	Company	Samplee_ty	Туре		Ga_ppm	and an extension of the second second			Rb_ppm		Ta_pp
07ah030-2 07ah034-1	2007	506923 F07991	5805367 North Spirit Lake	OGS	Rock	ICP-MS ICP-MS	0.01	0.33	24.2	0.01	9	1.2	0.04	
07an034-1 07ah042	2007	507991 505826	5804185 North Spirit Lake 5806255 North Spirit Lake	OGS	Rock	ICP-MS	60		34.3 35.9			68.8 19.7	0.83	
07ah042 07ah094-1	2007	517715	5807871 North Spirit Lake	OGS	Rock Rock	ICP-MS	20.6		45.2			28.2		
07ah099	2007	516869	5806379 North Spirit Lake	OGS	Rock	ICP-MS	30.9		34.4			52.8	0.44	
07ah102-2	2007	521507	5795928 North Spirit Lake	OGS	Rock	ICP-MS	74.3		46.6			188.7	1.22	
07ah104-1	2007	521775	5796527 North Spirit Lake	OGS	Rock	ICP-MS	42.8		64.5			95.3	9.87	
07ah106-1	2007	512644	5808519 North Spirit Lake	OGS	Rock	ICP-MS	36.3		51.3			85	0.79	
07ah116-1	2007	514010	5800665 North Spirit Lake	OGS	Rock	ICP-MS	67.9		23.6			113	1.03	
07ah123-2	2007	518865	5800947 North Spirit Lake	OGS	Rock	ICP-MS	6.8		12.9			1.6		
07ah132-1	2007	516395	5801318 North Spirit Lake	OGS	Rock	ICP-MS	57.1		26.4			81.3	1.04	
07ah137-1	2007	E16423	5800169 North Spirit Lake	OGS	Rock	ICP-MS	72.9		14.4			62		
07ah140-1	2007	£19524	5796006 North Spirit Lake	OGS	Rock	ICP-MS	27.9		43.6			79.8	0.83	
07ah141-3	2007	519375	5795923 North Spirit Lake	OGS	Rock	ICP-MS	6		5.2		349	1.9	0.78	
07ah141-4	2007	£19375	5795923 North Spirit Lake	OGS	Rock	ICP-MS	6.5		27.3		106	9.4	0.9	
07ah144-2	2007	518880	5796256 North Spirit Lake	OGS	Rock	ICP-MS	37.9	17.72	34.4	4.41	56	72.2	0.84	0.
07ah145-1	2007	£18724	5796261 North Spirit Lake	OGS	Rock	ICP-MS	46.4		38.3			68.3	0.82	
07ah147-1	2007	518612	5796411 North Spirit Lake	OGS	Rock	ICP-MS	45.1	18.18	31.1	4.49	47	48.5	0.99	0.
07ah149-2	2007	518182	5796153 North Spirit Lake	OGS	Rock	ICP-MS	34.7	17.47	38.3	3.06	50	42.9	0.79	0.
07ah150-1	2007	517957	5796134 North Spirit Lake	OGS	Rock	ICP-MS	40.2		74.3			56.7	0.83	
07ah152-2	2007	518056	5795949 North Spirit Lake	OGS	Rock	ICP-MS	19.3	19.21	30.8	4.64	15	40.1	1.17	0.
07ah154-1	2007	£17752	5796237 North Spirit Lake	OGS	Rock	ICP-MS	24.3	11.4	86.4	3.11	78	8.1	1.61	0.
07ah155-3	2007	517833	5796172 North Spirit Lake	OGS	Rock	ICP-MS	14.2	6.27	98.8	1.31	64	46.6	0.43	0
07ah158-2	2007	517519	5795898 North Spirit Lake	OGS	Rock	ICP-MS	44.3	17.38	45.4	2.82	49	67.1	0.64	0.
07ah162-1	2007	511225	5810023 North Spirit Lake	OGS	Rock	ICP-MS	76.3	21.77	37.3	7.82	30	68.8	1.22	0.
07ah178-1	2007	515000	5806716 North Spirit Lake	OGS	Rock	ICP-MS	20.9	14.35	21.1	2.43	104	46.5	0.69	0.
07ah195-1	2007	513195	5810794 North Spirit Lake	OGS	Rock	ICP-MS	11.3	18.09	88.6	3.74	180	39.3	0.56	0.
07ah203-1	2007	5)7422	5803532 North Spirit Lake	OGS	Rock	ICP-MS	96.4	20.26	60.8	5.8	54	97.7	1.17	0.
07ah209-1	2007	517577	5810151 North Spirit Lake	OGS	Rock	ICP-MS	56.7	14.01	36.1	9.04	4	143.2	0.91	0.
07ah220-1	2007	5)2772	5808286 North Spirit Lake	OGS	Rock	ICP-MS	49	20.43	163.6	5.55	329	64.5	1.1	0.
07ah221-1	2007	503219	5808631 North Spirit Lake	OGS	Rock	ICP-MS	69.6	17.27	40.7	5.22	29	87	0.98	0.
07ah225-1	2007	508193	5809036 North Spirit Lake	OGS	Rock	ICP-MS	28	17.49	70.2			71.4	1.12	0.
07ah234-1	2007	508613	5809590 North Spirit Lake	OGS	Rock	ICP-MS	57.1		20.5			35.9	0.41	
07ah234-1SP	2007	508613	5809590 North Spirit Lake	OGS	Rock	ICP-MS	57.3		20.1			36.2	0.47	
07JF026	2007	512393	5817797 Hewitt Lake	OGS	Rock	ICP-MS	19.3		30.6			79.1		
07JF049	2007	503270	5812962 Hewitt Lake	OGS	Rock	ICP-MS	23.6		17.4			40.5	0.86	
07JF081	2007	5)7826	5812877 Hewitt Lake	OGS	Rock	ICP-MS	59.3		23.7			78.5	0.7	
07JF085A	2007	507917	5810576 Hewitt Lake	OGS	Rock	ICP-MS	141		35.4			50.5	0.73	
07JF134	2007	500547	5810665 Hewitt Lake	OGS	Rock	ICP-MS	6.6		12.4			1.4	6.11	
07JF173	2007	501006	5810128 Hewitt Lake	OGS	Rock	ICP-MS	112		35.4			110.8	0.63	
07JF174	2007	501128	5809140 Hewitt Lake	OGS	Rock	ICP-MS	20.1		40.4			38.9	1.9	
07JF217	2007	512098	5815729 Hewitt Lake	OGS	Rock	ICP-MS	34.4		33.2		67	31.1	0.51	
07JF262	2007	501317	5807576 Hewitt Lake	OGS	Rock	ICP-MS	137.7		50			85.1	1.79	
07JF279	2007	511465	5811637 Hewitt Lake	OGS	Rock	ICP-MS	33.8		27.6			68.7	0.68	
07JF280	2007	511860	5811159 Hewitt Lake	OGS	Rock	ICP-MS	49.9		33.3			68.9	0.78	
07JF282	2007	511026	5811149 Hewitt Lake	OGS	Rock	ICP-MS	42.7	19.01	18.4		82	44	0.83	
07JF353	2007	5)9068	5813507 Hewitt Lake	OGS	Rock	ICP-MS	1	16.06	33.8			110.3	1.82	
07JF391	2007	511429	5812947 Hewitt Lake	OGS	Rock	ICP-MS	62.9		27			85.6		
07JF421	2007	511886	5813860 Hewitt Lake	OGS	Rock	ICP-MS	1.2		1.1			1.2	0.04	
07JF424	2007	507917	5810576 Hewitt Lake	OGS	Rock	ICP-MS	30.1		20.5			37.2		
07JF425	2007	511233	5813834 Hewitt Lake	OGS	Rock	ICP-MS	4.4		8.3			21.4	1.61	
07ls005-1	2007	503799	5807929 North Spirit Lake	OGS	Rock	ICP-MS	85.9		131.7			135.3	3.14	
07ls021	2007	511485	5806432 North Spirit Lake	OGS	Rock	ICP-MS	2.2		1.3			5.7	0.08	
07ls031-2	2007	509326	5805017 North Spirit Lake	OGS	Rock	ICP-MS	1.4	0.53	0.3			0.8	0.08	
07ls076-1	2007	515227	5809203 North Spirit Lake	OGS	Rock	ICP-MS	16.1		65.2			67.8	0.9	
07ls076-1SP	2007	£15227	5809203 North Spirit Lake	OGS	Rock	ICP-MS	16.8		63.8			70.9	0.98	
07ls076-2	2007	E15227	5809203 North Spirit Lake	OGS	Rock	ICP-MS	25.1	14.01	40.1			77.3	0.61	
07ls079	2007	514766	5808212 North Spirit Lake	OGS	Rock	ICP-MS	25.1		17.2			48.9	0.89	
07ls103-1	2007	504405	5805225 North Spirit Lake	OGS	Rock	ICP-MS	33.7	24.34	54.4			16.8	1.16	
07ls109-1	2007	505038	5804491 North Spirit Lake	OGS	Rock	ICP-MS	30	17.77	38.4	5.36	51	70.8	1.02	0.

#### **BLAZE** Minerals Limited

### 2007 OGS Sampling

Sample	Year		Northing		Company	Samplee_ty	Туре		Ga_ppm						
07ls109-1	2007	505038		North Spirit Lake	OGS	Rock	ICP-MS	30		38.4	5.36	51			0.5
07ls118-2	2007	519221		North Spirit Lake	OGS	Rock	ICP-MS	49.2		31.9	4.8	34			0.4
07ls121-1	2007	518618		North Spirit Lake	OGS	Rock	ICP-MS	10		7.8	2.36	85			0.2
07ls122-1	2007	518551		North Spirit Lake	OGS	Rock	ICP-MS	9		27.7	2.42	117	3.2		0.2
07ls126-2	2007	518378		North Spirit Lake	OGS	Rock	ICP-MS	26.2		99.6	5.67	208			0.6
07ls129-2	2007	511468		North Spirit Lake	OGS	Rock	ICP-MS	48.6		27.6	3.87	21			0.3
07ls134-2	2007	510788		North Spirit Lake	OGS	Rock	ICP-MS	84.5		38.6	3.98				0.3
07MW036	2007	508512		Hewitt Lake	OGS	Rock	ICP-MS	131		25	6.27	12			0.6
07MW158	2007	501095		Hewitt Lake	OGS	Rock	ICP-MS	20.8		73.9	5.4	13			0.5
07MW182	2007	498153		Hewitt Lake	OGS	Rock	ICP-MS	2.3		10.1	0.71	1905	1.5		0.1
07NH007	2007	512575		Hewitt Lake	OGS	Rock	ICP-MS	48.5		28.6	3.62	39			0.3
07NH088	2007	511778		Hewitt Lake	OGS	Rock	ICP-MS	37.2		23	5.62	70			0.5
07NH165	2007	512500		Hewitt Lake	OGS	Rock	ICP-MS	10.4		17.1	11.1	1.5			0.9
07sb008-2	2007	504339	5807203	North Spirit Lake	OGS	Rock	ICP-MS	26.7		16	2,1	20			0.2
07sb013-1	2007	503167		North Spirit Lake	OGS	Rock	ICP-MS	6.7	14.58	20	1.85	83	8		0.1
07sb014-1	2007	503242		North Spirit Lake	OGS	Rock	ICP-MS	5.8	12.49	11.4	1.49	108	3.9	0.43	0.1
07sb016-2	2007	503972	5807146	North Spirit Lake	OGS	Rock	ICP-MS	18.6	14.59	18.2	2.98	196	1.6	0.74	0.2
07sb020-1	2007	505486	5805019	North Spirit Lake	OGS	Rock	ICP-MS	3	2.86	3.4	0.22	784	1.8	0.09	0.1
07sb028-3	2007	504436	5804619	North Spirit Lake	OGS	Rock	ICP-MS	30.8	22.03	47.1	8.36	76	101.1	1.49	0.6
07sb028-3 SP	2007	504436	5804619	North Spirit Lake	OGS	Rock	ICP-MS	30.8	21.5	42.4	8.3	76	97.3	1.47	0.7
07sb029-2	2007	504668	5804885	North Spirit Lake	OGS	Rock	ICP-MS	42.3	17.17	37.2	3.5	89	24	0.72	0.2
07sb042-1	2007	510868	5808833	North Spirit Lake	OGS	Rock	ICP-MS	25.2	13.14	23	2.98	370	132.1	0.73	0.2
07sb049-2	2007	505744	5802087	North Spirit Lake	OGS	Rock	ICP-MS	44.4	16.75	44.9	4.94	15	85.8	0.84	0.5
07sb058-1	2007	505649	5804853	North Spirit Lake	OGS	Rock	ICP-MS	27.3	11.1	21.9	2.41	55	17	1.11	0.2
07sb059-1	2007	517394	5808385	North Spirit Lake	OGS	Rock	ICP-MS	9.2	13.33	42.4	1.7	186	3.9	0.44	0.1
07sb062-1	2007	517077	5807588	North Spirit Lake	OGS	Rock	ICP-MS	12.8	16.71	15.1	3.65	148	2.5	0.61	0.2
07sb078-1	2007	511695		North Spirit Lake	OGS	Rock	ICP-MS	1.1		4.7	0.21	1117	0.3	0.04	0.1
07sb085-1	2007	511493		North Spirit Lake	OGS	Rock	ICP-MS	1.8	4.14	7	0.24	1377	0.7	0.09	0.1
07sb095-1	2007	507351		North Spirit Lake	OGS	Rock	ICP-MS	11		44.1	3.12	91			0.2
07sb098-1	2007	510843		North Spirit Lake	OGS	Rock	ICP-MS	5		33.9	1.5	195	22.6		0.1
07sb107	2007	507850		North Spirit Lake	OGS	Rock	ICP-MS	61.2		38.7	3.96	65			0.3
07sb108-1	2007	508518		North Spirit Lake	OGS	Rock	ICP-MS	4.1		9.3	1.23	453			0.1
07sb108-2	2007	508518		North Spirit Lake	OGS	Rock	ICP-MS	36.8		29.4	3.57	67	40.1		0.2
07sb109-1	2007	508639		North Spirit Lake	OGS	Rock	ICP-MS	51.7		26.8	3.55	13			0.3
07sb111-1	2007	508727		North Spirit Lake	OGS	Rock	ICP-MS	3.9		106.6	1.17	240			0.1
07sb112-2	2007	509700		North Spirit Lake	OGS	Rock	ICP-MS	18.7		3.5	3.74	657	16.8		0.3
07sb125-1	2007	509105		North Spirit Lake	OGS	Rock	ICP-MS	43.3		51	3.46	9			0.2
07sb126-1	2007	509193		North Spirit Lake	OGS	Rock	ICP-MS	40.0	14.1	75.7	0.6	180	43.2		0.2
07sb132-1	2007	516075		North Spirit Lake	OGS	Rock	ICP-MS	2.6		133.4	0.58	378			0.1
07sb133-1	2007	515983		North Spirit Lake	OGS	Rock	ICP-MS	28.9		39.6	4.41	112			0.5
07sb153-1	2007	515190		North Spirit Lake	OGS	Rock	ICP-MS	6.7		8.3	1.07	120	6		0.5
07sb153-1	2007	514704		North Spirit Lake	OGS	Rock	ICP-MS	2.2		6.2	0.27	1006	1.8		0.1
07sb154-1 SP	2007	514704			OGS			2.2		6.4	0.27	987	1.8		0.1
	2007	516574		North Spirit Lake		Rock	ICP-MS ICP-MS	33.4		304.8	3.85	52			0.1
07sb156				North Spirit Lake	OGS	Rock					9.98	3			
07sb157-1	2007	517467		North Spirit Lake	OGS	Rock	ICP-MS	56.1		88.4	9.98				0.9
07sb163-1	2007	502471		North Spirit Lake	OGS	Rock	ICP-MS	14.4	16.08	29.5		51			0.3
07sb175-2	2007	521640		North Spirit Lake	OGS	Rock	ICP-MS	30.1		29	38.56	5			6.5
07sb177-1	2007	521282		North Spirit Lake	OGS	Rock	ICP-MS	11.3		28	3.3	93			0.2
07sb196-1	2007	504645		North Spirit Lake	OGS	Rock	ICP-MS	90.4		24.9	5.13	70			0.3
07sb203-1	2007	518131		North Spirit Lake	OGS	Rock	ICP-MS	19.2		44.8	2.19	72			0.2
07sb209-3	2007	519639		North Spirit Lake	OGS	Rock	ICP-MS	46.8		43.8	4.58	41			0.4
07sb214-1	2007	513011		North Spirit Lake	OGS	Rock	ICP-MS	46.2		18.9	4.36	37			0.4
07sb215-1	2007	513062		North Spirit Lake	OGS	Rock	ICP-MS	36.4		18.1	3.47	17			0.3
07sb220-1	2007	514008		North Spirit Lake	OGS	Rock	ICP-MS	39.4		13.2	7.57	7			0.7
07sb227-1	2007	518338		North Spirit Lake	OGS	Rock	ICP-MS	26		102.6	4.01	39			0.3
07sb238-1	2007	516328		North Spirit Lake	OGS	Rock	ICP-MS	32.9		22.3	12.3	1.5			0.8
07sb239-1	2007	516251		North Spirit Lake	OGS	Rock	ICP-MS	22.4		53.8	3.63	85			0.4
07sb239-3	2007	516251	5804547	North Spirit Lake	OGS	Rock	ICP-MS	6.6	12.99	90	1.12	295	14	0.33	0.1
07sb242-1	2007	515424	5806145	North Spirit Lake	OGS	Rock	ICP-MS	9.1	5.68	5.3	1.88	72	4.4	1.45	0.1
07sb257-1	2007	516611	5799356	North Spirit Lake	OGS	Rock	ICP-MS	42.3	16.99	87.3	3.94	19	83.6	0.7	0.4

20



Sample	Year		Northing		Company	Samplee_ty	Туре						Rb_ppm		
07sb258-1	2007	516126		North Spirit Lake	OGS	Rock	ICP-MS	45.8	16.96	25.2	4.92	21	92.4	0.7	0.4
07sb261-1	2007	517955	5799999	North Spirit Lake	OGS	Rock	ICP-MS	54.6	13.07	19.2	4.25	162	59	0.83	0.3
07sb265-1	2007	518942	5799147	North Spirit Lake	OGS	Rock	ICP-MS	5.2	16.88	26.3	1.31	28	5.6	1.07	0.1
07sb270-1	2007	518793	5799766	North Spirit Lake	OGS	Rock	ICP-MS	4.2	1.63	8.3	0.48	3	0.8	0.27	0.1
07sb271-2	2007	519868	5796025	North Spirit Lake	OGS	Rock	ICP-MS	8.8	14.88	37.1	2.62	97	10	0.66	0.2
07sb274-1	2007	519762	5795226	North Spirit Lake	OGS	Rock	ICP-MS	12.1	19.21	21.4	3.74	18	2	0.71	0.3
07sb279-2	2007	518634		North Spirit Lake	OGS	Rock	ICP-MS	10.4	21.57	126.3	3.64	116	5.3	1.3	0.2
07-1-202.2	2007	E107E0		Marsh Califiel ales	000	Deak	ICD MC	70.0	17.75	20.2	4.99		74.4	0.00	
Sample	Year	Easting			Company	Samplee_ty	Туре	Ce_ppm			Nb_ppm		Rb_ppm		
07tm149	2007	513109		North Spirit Lake	OGS	Rock	ICP-MS	42.9					63.9	0.76	
07tm177-3	2007	514639		North Spirit Lake	OGS	Rock	ICP-MS	33.2							
07tm181-3	2007	513119		North Spirit Lake	OGS	Rock	ICP-MS	65.1							
07tm184-3	2007	512193		North Spirit Lake	OGS	Rock	ICP-MS	42						0.68	
07tm196-3	2007	520169		North Spirit Lake	OGS	Rock	ICP-MS	26.1							
07tm196-3 SP	2007	520169		North Spirit Lake	OGS	Rock	ICP-MS	22.1							
07tm197-3	2007	520296	5796447	North Spirit Lake	OGS	Rock	ICP-MS	9.4	17.6	100	3.2	124	3.9	0.71	0.2
07tm203-3	2007	520926	5795520	North Spirit Lake	OGS	Rock	ICP-MS	48.4	20.69	43.4	26.34	3	254.3	2.16	4.9
07tm213-3	2007	512085	5800089	North Spirit Lake	OGS	Rock	ICP-MS	41.4	23.16	18	4.08	33	79.7	1.39	0.4
07tm251-3	2007	516418	5804110	North Spirit Lake	OGS	Rock	ICP-MS	3.3	33.49	67.3	42.01	5	170.4	7.17	21
07tm264-3	2007	513528		North Spirit Lake	OGS	Rock	ICP-MS	57.4	13.7	28.7	8.21	5	163.1	1	0.8
07tm317-3	2007	508047	5808662	North Spirit Lake	OGS	Rock	ICP-MS	24.2	17.18	54.8	4.14	40	39.4	0.5	0.3
07tm319-3	2007	509699		North Spirit Lake	OGS	Rock	ICP-MS	0.6							
07tm334-3	2007	514169		North Spirit Lake	OGS	Rock	ICP-MS	5.8						0.25	
07tm342-3	2007	512929		North Spirit Lake	OGS	Rock	ICP-MS	46.8						0.93	
07tm343-3	2007	512945		North Spirit Lake	OGS	Rock	ICP-MS	19.4				6			
07tm347-3	2007	510887		North Spirit Lake	OGS	Rock	ICP-MS	4.7							
07tm347-3 SP		510887		North Spirit Lake	OGS	Rock	ICP-MS	5.5							
07tm351-3	2007	510820		North Spirit Lake	OGS	Rock	ICP-MS	43.2							
07tm364-3	2007	513891		North Spirit Lake	OGS	Rock	ICP-MS	10.9							
07tm370-3	2007	506448		North Spirit Lake	OGS	Rock	ICP-MS	18.6							
07tm372-3	2007	506847			OGS	Rock	ICP-MS	23.5							
07tm374-3	2007	506590		North Spirit Lake North Spirit Lake	OGS	Rock	ICP-MS	25.0							
					OGS			20.4							
07tm379-3	2007	515624		North Spirit Lake		Rock	ICP-MS								
07tm380-3	2007	515050		North Spirit Lake	OGS	Rock	ICP-MS	5.9							
07tm384-3	2007	515256		North Spirit Lake	OGS	Rock	ICP-MS	7.8							
07tm388-3	2007	504295		North Spirit Lake	OGS	Rock	ICP-MS	14.1							
07tm402-3	2007	509668		North Spirit Lake	OGS	Rock	ICP-MS	36.6							
07tm430-2	2007	501970		North Spirit Lake	OGS	Rock	ICP-MS	24.4							
07tm433-2	2007	501583		North Spirit Lake	OGS	Rock	ICP-MS	25.7	25.53	73.7	9.47	103	64.1	.1.11	0.6
07tm009-2	2007	504955		North Spirit Lake	OGS	Rock	ICP-MS	20.4	10.23		3.03	51		0.74	
07tm010-2	2007	504795		North Spirit Lake	OGS	Rock	ICP-MS	17.3	6.35	7.3	1.82	27	6.8	1.25	0.2
07tm012-2	2007	504064		North Spirit Lake	OGS	Rock	ICP-MS	8.6	5.15		1.82	18	18.2	0.53	
07tm012-2	2007	504514		North Spirit Lake	OGS	Rock	ICP-MS	58.5	18.33		8.33	50	48.2	1.95	
07tm015-2	2007	506341		North Spirit Lake	OGS	Rock	ICP-MS	51.3	17.84	27.1	5.1	18	40.2	1.55	
	2007							32.1			5.21	50			
07tm019-2		506980		North Spirit Lake	OGS	Rock	ICP-MS		16.66				75.7	1.07	0.4
07tm021-2	2007	506670		North Spirit Lake	OGS	Rock	ICP-MS	33.5	17.55		5.93	11		0.95	
07tm022-2	2007	505646		North Spirit Lake	OGS	Rock	ICP-MS	45.6	22.84	101.5	6.33	58	55.1	1.7	
07tm023-2	2007	506937		North Spirit Lake	OGS	Rock	ICP-MS	15.6	23.22		6.6	68	21.7	2.06	0.7
07tm025	2007	505679		North Spirit Lake	OGS	Rock	ICP-MS	2.3	8.56	51.8	0.42		5.7	0.14	0.1
07tm030	2007	504461		North Spirit Lake	OGS	Rock	ICP-MS	14.9	7.44	11.4	1.99	19	22.5	0.65	0.2
07tm032-1	2007	503678		North Spirit Lake	OGS	Rock	ICP-MS	25.5	19.59		7.49	44		1.05	0.5
07tm032-2	2007	503678		North Spirit Lake	OGS	Rock	ICP-MS	0.4	28.68		32.08	1.5	300	16.68	42.3
07tm098-2	2007	508815		North Spirit Lake	OGS	Rock	ICP-MS	31.1	19.12		3.51	15		0.78	0.3
07tm105	2007	507357	5800469	North Spirit Lake	OGS	Rock	ICP-MS	23.5	17.63		7.06	7		3.4	
07tm105 SP	2007	507357		North Spirit Lake	OGS	Rock	ICP-MS	23.7	18.12	85.5	7.64	7	257.5	3.7	3.6
07tm111	2007	506057	5804671	North Spirit Lake	OGS	Rock	ICP-MS	35.4	19.56	34.4	3.62	24	79.3	0.8	0.3
07tm113	2007	505782		North Spirit Lake	OGS	Rock	ICP-MS	21.8	13.24	40.5	2.98	37	48.1	0.67	0.3
07tm121	2007	513922		North Spirit Lake	OGS	Rock	ICP-MS	40	17.5		4.24	33		0.7	
07tm125	2007	514633		North Spirit Lake	OGS	Rock	ICP-MS	32.3	17.41		4.81	43		2.23	

18



Sample	Year	Easting	Northing	Project	Company	Samplee_ty	Type	Ce_ppm	Ga_ppm	Li_ppm	Nb_ppm	Ni_ppm	Rb_ppm	Sn_ppm	Ta_ppm
07tm149	2007	513109	5805119	North Spirit Lake	OGS	Rock	ICP-MS	42.9	18.83	36.6	3.6	27	63.9	0.76	0.3
07tm177-3	2007	514639	5810413	North Spirit Lake	OGS	Rock	ICP-MS	33.2	15.89	25.8	3.53	21	102.6	0.82	0.3
07tm181-3	2007	513119	5810862	North Spirit Lake	OGS	Rock	ICP-MS	65.1	11.84	7.9	2.13	571	2.4	1.03	0.2
07tm184-3	2007	512193	5810775	North Spirit Lake	OGS	Rock	ICP-MS	42	17.62	29.8	3.75	24	73.7	0.68	0.3
07tm196-3	2007	520169	5796637	North Spirit Lake	OGS	Rock	ICP-MS	26.1	13.97	76.4	3.89	108	54.5	1.36	0.3
07tm196-3 SP	2007	520169	5796637	North Spirit Lake	OGS	Rock	ICP-MS	22.1	12.05	57.7	3.52	92	45.6	1.01	0.3
07tm197-3	2007	520296	5796447	North Spirit Lake	OGS	Rock	ICP-MS	9.4	17.61	100	3.2	124	3.9	0.71	0.2
07tm203-3	2007	520926	5795520	North Spirit Lake	OGS	Rock	ICP-MS	48.4	20.69	43.4	26.34	3	254.3	2.16	4.9
07tm213-3	2007	512085	5800089	North Spirit Lake	OGS	Rock	ICP-MS	41.4	23.16	18	4.08	33	79.7	1.39	0.4
07tm251-3	2007	516418	5804110	North Spirit Lake	OGS	Rock	ICP-MS	3.3	33.49	67.3	42.01	5	170.4	7.17	21
07tm264-3	2007	513528	5803188	North Spirit Lake	OGS	Rock	ICP-MS	57.4	13.71	28.7	8.21	5	163.1	1	0.8
07tm317-3	2007	508047	5808662	North Spirit Lake	OGS	Rock	ICP-MS	24.2	17.18	54.8	4.14	40	39.4	0.5	0.3
07tm319-3	2007	509699	5803944	North Spirit Lake	OGS	Rock	ICP-MS	0.6	2.52	1.5	0.07	1718	0.9	0.04	0.1
07tm334-3	2007	514169	5804879	North Spirit Lake	OGS	Rock	ICP-MS	5.8	15.04	318.8	0.61	332	63	0.25	0.1
07tm342-3	2007	512929	5804128	North Spirit Lake	OGS	Rock	ICP-MS	46.8	13.89	24.3	7.12	9	123.1	0.93	0.6
07tm343-3	2007	512945	5804039	North Spirit Lake	OGS	Rock	ICP-MS	19.4	7.48	5.7	2.97	6	40.1	0.52	0.2
07tm347-3	2007	510887	5806655	North Spirit Lake	OGS	Rock	ICP-MS	4.7	16.29	46.3	1.63	137	18.4	0.2	0.1
07tm347-3 SP	2007	510887	5806655	North Spirit Lake	OGS	Rock	ICP-MS	5.5	15.87	43.5	1.67	127	18.6	0.26	0.1
07tm351-3	2007	510820	5808267	North Spirit Lake	OGS	Rock	ICP-MS	43.2	18.35	23	3,48	22	83.4	0.55	0.3
07tm364-3	2007	513891	5810773	North Spirit Lake	OGS	Rock	ICP-MS	10.9	9.22	7.1	0.88	163	9	0.33	0.1
07tm370-3	2007	506448	5803005	North Spirit Lake	OGS	Rock	ICP-MS	18.6	11.94	42.5	2.66	457	81.9	0.5	0.2
07tm372-3	2007	506847	5802793	North Spirit Lake	OGS	Rock	ICP-MS	23.5	13.66	22.2	2.93	352	35.8	0.45	0.2
07tm374-3	2007	506590	5803200	North Spirit Lake	OGS	Rock	ICP-MS	26.4	16.62	23.3	2.42	72	41.1	0.46	0.2
07tm379-3	2007	515624	5807260	North Spirit Lake	OGS	Rock	ICP-MS	20.9	9.92	25.5	3.52	88	58.9	0.69	0.4
07tm380-3	2007	515050	5807381	North Spirit Lake	OGS	Rock	ICP-MS	5.9	3.41	6.7	1.25	70	24.3	3.1	0.1
07tm384-3	2007	515256		North Spirit Lake	OGS	Rock	ICP-MS	7.8	16.79	24.9	2.93	49	6.4	0.24	0.2
07tm388-3	2007	504295	5809120	North Spirit Lake	OGS	Rock	ICP-MS	14.1	19.54	47.9	20.28	1.5	185.9	1.67	5.7
07tm402-3	2007	509668		North Spirit Lake	OGS	Rock	ICP-MS	36.6	16.38	44	3.95	132	131.9	0.59	0.3
07tm430-2	2007	501970		North Spirit Lake	OGS	Rock	ICP-MS	24.4	20.83	26.1	8.53	52	18.1	0.55	0.6
07tm433-2	2007	501583		North Spirit Lake	OGS	Rock	ICP-MS	25.7	25.53		9.47	103			