

## ASX Release (CZI) 18 June 2019

# **Outstanding Drill Results at One Tree Hill Prospect**

## **HIGHLIGHTS**

- Multiple high-grade Cu intersections in drill hole CZD0099 representing the best results at the One Tree Hill prospect to date
- Mineralisation is open in all directions
- Near-surface mineralisation provides potential for shallow resources
- One Tree Hill continues to develop as an exciting exploration prospect with any resource potential supporting Nebo-Babel development
- Follow-up programs underway

Cassini Resources Limited (ASX:CZI) ("Cassini" or the "Company") is pleased to announce results from the latest drilling at the One Tree Hill Prospect within the West Musgrave Project ("WMP" or the "Project") in Western Australia. The exploration program is funded as part of the JV Agreement ("JV" or "the Agreement") with OZ Minerals Limited (ASX:OZL) ("OZ Minerals"). The JV partners are currently undertaking a Pre-feasibility Study (PFS) on the Nebo-Babel deposits in conjunction with a regional exploration program across the WMP.

Cassini Managing Director Richard Bevan commented, "CZD0099 has exceeded our expectations. We've intersected several mineralised zones that were effectively blind to previous geophysical modelling, and this presents real opportunities for further exploration success. It's also worth recognising that whilst this is only our 6<sup>th</sup> hole at the One Tree Hill Prospect, it is showing all the hallmarks of a major mineralised system with the potential to add future mine life and value to the West Musgrave Project. The exploration results continue to confirm the excellent prospectivity and potential of the Project."

#### CZD0099 Results

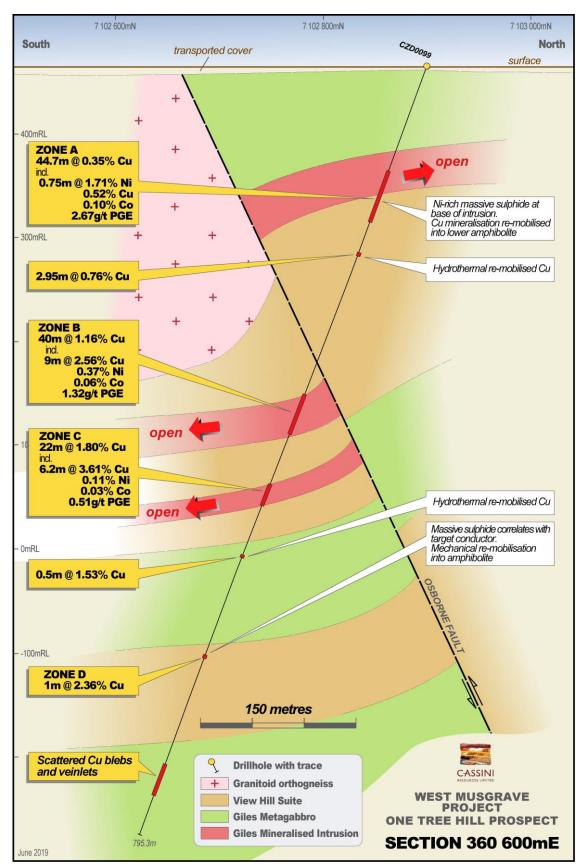
High-grade results include:

- 9m @ 2.56% Cu, 0.37% Ni, 0.06% Co & 1.32g/t PGE from 344m within a broader disseminated zone of 40m @ 1.16% Cu from 343m (Zone B)
- 6.2m @ 3.61% Cu, 0.11% Ni, 0.03% Co & 0.51g/t PGE from 435.8m within 22m @ 1.80% Cu from 435m (Zone C)
- 0.75m @ 1.71% Ni, 0.52% Cu, 0.10% Co & 2.67g/t PGE from 133m within 44.7m @ 0.35% Cu from 116.3m (Zone A). This is the first significant zone of nickel-rich massive sulphides at this prospect.

For complete results see Table 1 and Figure 1.

#### **Background and Interpretation**

Diamond Drill hole CZD0099 targeted a large "off-hole" electromagnetic (EM) conductor from CZD0087A drilled in 2018. This hole was designed to drill through the "Osborne Fault", recognised in the previous drill program, then test the conductor at an approximate depth of 650m. The hole was collared 200m to



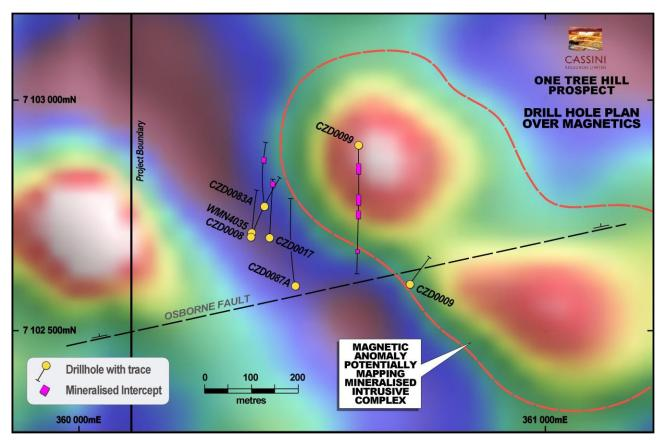
the northeast of previous drilling in a discrete magnetic anomaly (Figure 2). As a result, the upper part of the hole has tested geology not previously drilled at this prospect.

Figure 1. Section 360600E showing mineralised intercepts in CZD0099.

The hole has intersected three mineralised Giles-age meta-gabbro intrusions prior to reaching target depth. None of these intrusions, or the associated Cu mineralisation, had previously been recognised in EM data. This has raised doubts about the effectiveness of previous EM surveys that, until now, had been considered to have sterilised the immediate One Tree Hill prospect area.

Four distinct zones of mineralisation were intersected in the hole:

- Zone A. Predominantly disseminated copper mineralisation in a meta-gabbro intrusion starting at 100m below surface. The unit includes a nickel-rich basal massive sulphide and is the first time this style of mineralisation has been recognised at One Tree Hill. Mineralisation extends into the underlying amphibolite of the View Hill Suite, probably through mechanical and metamorphic remobilisation processes. This zone likely correlates with the upper mineralised zone intersected in CZD0017 and broad anomalism in nearby holes (Figure 4). This demonstrates likely strike continuity of at least 200m.
- **Zone B.** A broad zone of mineralised meta-gabbro with a copper-rich massive sulphide at the top of the unit. The massive sulphide has potentially been remobilised through mechanical processes associated with the Osborne Fault.
- **Zone C**. A second broad zone of copper-rich gabbro, also with a massive sulphide component at the top of the unit.
- **Zone D**. A very narrow massive sulphide zone that corresponds with the target EM conductor. This is hosted in amphibolite of the View Hill Suite and likely represents further remobilisation of massive sulphide from some nearby source.



**Figure 2**. Drill hole plan over first vertical derivative magnetics image. Note earlier drilling is situated in a magnetic low (cool colours), while CZD0099 and more significant anomalism is sited within the magnetic high (warm colours). The Osborne Fault appears to have off-set the magnetic anomaly which remains untested to the east and south east. CZD0009 was only drilled to a depth of 135m which is not considered deep enough to have tested the mineralised horizons intersected in this program.

Several other narrow veins of copper mineralisation were also intersected, which do not represent a target in themselves, but rather point to as yet undiscovered zones of primary magmatic mineralisation. Assays from 638m to end of hole are still pending. Scattered copper anomalism is expected to be returned from several veinlets in a zone between 733 – 758m.

Zones B & C have associated magnetite with a strong magnetic response, therefore suggesting that magnetics may be an alternative tool to map the mineralised intrusions. It is important to note that CZD0099 was sited on a distinct magnetic anomaly which extends over 800m to the south east.

In summary, this hole has demonstrated:

- High-grade copper and nickel mineralisation at shallow depths
- Mineralisation occurs on both sides of the Osborne Fault
- Previous EM surveys have failed to map out shallow, relatively high-grade Cu mineralisation
- Mineralisation has likely strike continuity over at least 200m and is open in every direction
- Mineralisation could potentially be mapped by magnetics

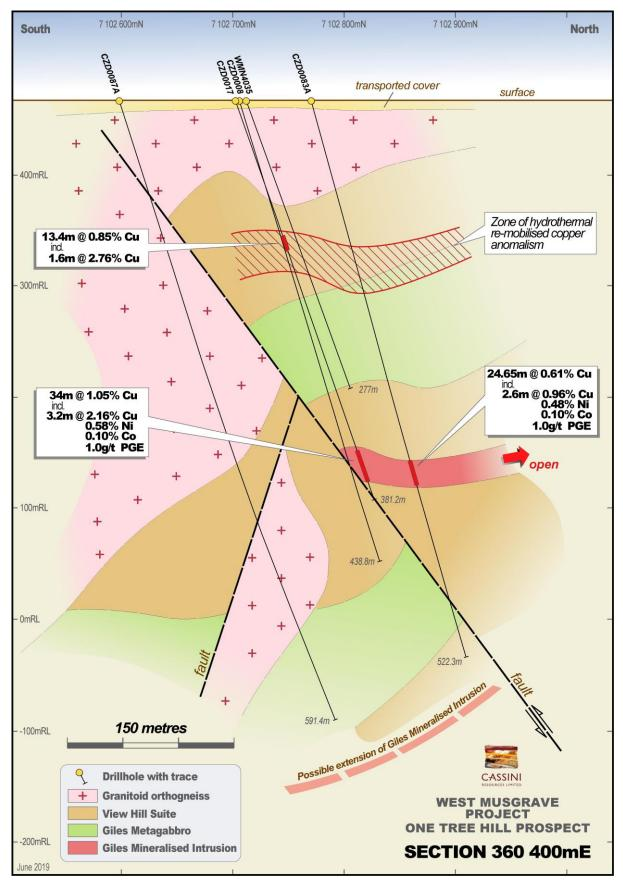
#### **Next Steps**

High resolution magnetic data is considered very important for future exploration at One Tree Hill. Current magnetic data is relatively coarse and does not allow confident mapping of lithologies and structures at the prospect scale. Thus, an airborne magnetic survey has been planned as a first step prior to follow-up drilling. The magnetic survey will extend west across the tenement boundary into Cassini's 100% held Mt Squires Project to assist exploration at both projects. The survey will also extend north east to ensure complete high-resolution coverage of the entire extent between One Tree Hill and Nebo-Babel. It is expected that surveying and processing will be completed by the end of July.

The interpretation of new magnetic data will assist follow-up drill targeting. The relatively shallow nature of the upper parts of this system means that at least that part is amenable to testing by RC rather than Diamond drilling, which is both faster and cheaper.



Figure 3. Diamond drilling operations at One Tree Hill. Note the extensive sand cover, including sand dunes in the background, which obscures bedrock.



**Figure 4**. Section 360400E showing results of previous drill programs. The upper zone of hydrothermal copper mineralisation and anomalism is considered to correlate with Zone A in CZD0099.

#### Table 1. CZD0099Significant Drill Intercepts<sup>1</sup>.

									INTERS	ECTIONS	3	
HOLE ID	East	North	RL	Dip	Azi	EOH (m)	From (m)	Width <sup>2</sup> (m)	Cu %	Ni %	Co %	PGE g/t
CZD0099	360599	7102902	468	-70	180	795.3	116.3	44.7	0.35	0.07	0.01	0.41
						Incl	133.0	0.75	0.52	1.71	0.10	2.67
						And	133.75	3.95	1.14	0.10	0.10	1.07
							196.3	2.95	0.76	0.01	0.01	0.05
							343.0	40.0	1.16	0.12	0.02	0.58
						Incl	344.0	9.0	2.56	0.37	0.06	1.32
							435.0	22.0	1.80	0.06	0.02	0.27
						Incl	435.8	6.2	3.61	0.11	0.03	0.51
							513.5	0.5	1.53	0.01	0.01	0.01
							610.3	1.0	2.36	0.33	0.05	1.40

**Notes:** 1. Assays between 638 – 795.3m are pending. 2. Widths are downhole width. There is insufficient drilling to determine true widths of the host intrusions or the higher-grade massive sulphides.

For further information, please contact:

## Richard Bevan

Managing Director

Cassini Resources Limited Telephone: +61 8 6164 8900 E-mail: <u>admin@cassiniresources.com.au</u>

#### About the Company

Cassini Resources Limited (ASX: CZI) is a base and precious metals developer and explorer based in Perth. In April 2014, Cassini acquired its flagship West Musgrave Project (WMP), located in Western Australia. The Project is a new mining camp with three existing nickel and copper sulphide deposits and a number of other significant regional exploration targets already identified. The WMP is the largest undeveloped nickel - copper project in Australia.

In August 2016, Cassini entered into a three-stage \$36M Farm-in/Joint Venture Agreement with prominent Australian mining company OZ Minerals Ltd (ASX: OZL). The Joint Venture provides a clear pathway to a decision to mine and potential cash flow for Cassini.

Cassini is also progressing its Mt Squires Gold Project, and the Yarawindah Nickel - Copper - Cobalt Project (CZI 80%), both located in Western Australia.

#### **Competent Persons Statement**

The information in this report that relates to Exploration Results is based on information compiled or reviewed by Mr Greg Miles, who is an employee of the company. Mr Miles is a Member of the Australian Institute of Geoscientists and has sufficient experience of relevance to the styles of mineralisation and the types of deposits under consideration, and to the activities undertaken, to qualify as a Competent Person as defined in the 2012 Edition of the Joint Ore Reserves Committee (JORC) Australasian Code for Reporting of Exploration Results, Mineral Resources and Ore Reserves. Mr Miles consents to the inclusion in this report of the matters based on information in the form and context in which it appears.

The Company is not aware of any new information or data, other than that disclosed in this report, that materially affects the information included in this report and that all material assumptions and parameters underpinning Exploration Results, Mineral Resource Estimates and Production Targets as reported in the market announcements dated 28 November 2018 continue to apply and have not materially changed.

### ANNEXURE 1:

The following Tables are provided to ensure compliance with the JORC Code (2012) edition requirements for the reporting of the Exploration Results at the One Tree Hill Prospect.

Criteria	JORC Code explanation	Commentary
Sampling techniques	Nature and quality of sampling (eg cut channels, random chips, or specific specialised industry standard measurement tools appropriate to the minerals under investigation, such as down hole gamma sondes, or handheld XRF instruments, etc). These examples should not be taken as limiting the broad meaning of sampling.	Samples comprise half core in HQ3 core and quarter core in PQ3 core to lengths no longer than 2m and separated by geological boundaries where appropriate. Portable XRF has been used to confirm the presence of nickel and copper mineralisation but is not considered suitable for public release.
	Include reference to measures taken to ensure sample representivity and the appropriate calibration of any measurement tools or systems used.	Drill hole locations were surveyed by handheld GPS units. Sampling has been carried out under Cassini protocols and QAQC procedures as per industry best practice.
	Aspects of the determination of mineralisation that are Material to the Public Report. In cases where 'industry standard' work has been done this would be relatively simple (eg 'reverse circulation drilling was used to obtain 1 m samples from which 3 kg was pulverised to produce a 30 g charge for fire assay'). In other cases more explanation may be required, such as where there is coarse gold that has inherent sampling problems. Unusual commodities or mineralisation types (eg submarine nodules) may warrant disclosure of detailed information.	Diamond drilling was used to obtain approximately 1m (or smaller where appropriate) samples which have been crushed and from which approximately 3 kg is pulverised (total prep) to produce a sub sample for analysis. XRF fusion was used to determine Al <sub>2</sub> O <sub>3</sub> , As BaO, CaO, Co, Cr, Cu, Fe <sub>2</sub> O <sub>3</sub> , K <sub>2</sub> O, MgO, Na <sub>2</sub> O,Nb, Ni,P <sub>2</sub> O <sub>5</sub> , Pb, S, SiO <sub>2</sub> , Sn, Sr, TiO2,, V, Zn, ZrO <sub>2</sub> . Othe elements of interest have been determined by four acid digest with an ICP/MS finish. Au, Pt and Pd have been analysed by fire assay process (40 gm) and determined by ICP/MS.
Drilling techniques	Drill type (e.g. core, reverse circulation, open-hole hammer, rotary air blast, auger, Bangka, sonic etc) and details (e.g. core diameter, triple of standard tube, depth of diamond tails, face-sampling bit or other type, whether core is orientated and if so, by what method, etc).	Diamond drilling accounts for 100% of the drilling completed by Cassini and comprises PQ3 and HQ3 diameter core samples.
Drill sample recovery	Method of recording and assessing core and chip sample recoveries and results assessed.	Overall core recoveries are >95% and there has been no significant sample recovery problems
	Measures taken to maximise sample recovery and ensure representative nature of the samples.	Samples are routinely checked for recovery.
	Whether a relationship exists between sample recovery and grade and whether sample bias may have occurred due to preferential loss/gain of fine/coarse material.	No sample bias has been observed.
Logging	Whether core and chip samples have been geologically and geotechnically logged to a level of detail to support appropriate Mineral Resource estimation, mining studies and metallurgical studies.	All core has been geologically logged and the level of understanding of geological variables increases with the maturity of the prospect. The level of understanding is considered sufficient to include in future resource estimates.
	Whether logging is qualitative or quantitative in nature. Core (or costean, channel, etc) photography.	Logging at the West Musgrave Project records lithology, mineralogy, mineralisation, weathering, colour and other relevant features of the samples. Logging of core is both qualitative (e.g. colour) and quantitative (e.g. mineral percentages).
	The total length and percentage of the relevant intersections logged.	All drillholes have been logged in full.
	If core, whether cut or sawn and whether quarter, half or all core taken.	Half core in HQ3 and quarter core in PQ3 has been used for all samples sent for analysis.

Sub-sampling techniques and sample preparation	If non-core, whether riffled, tube sampled, rotary split, etc and whether sampled wet or dry.	Not applicable, not non-core.			
Sample preparation	For all sample types, the nature, quality and appropriateness of the sample preparation technique.	The sample preparation of diamond samples at One Tree Hill follows industry best practice in sample preparation involving oven drying, followed by primary crushing of the whole sample, secondary crushing, riffle splitting to obtain a subsample for pulverisation (total prep) using Essa LM5 grinding mills to a grind size of 90% passing 75 micron.			
	Quality control procedures adopted for all sub- sampling stages to maximise representivity of samples.	Field QC procedures involve the use of certified reference material (CRM) as assay standards and blanks along with field duplicates. The insertion rate of these will average 1:20 with an increased rate in mineralised zones			
	Measures taken to ensure that the sampling is representative of the in situ material collected, including for instance results for field duplicate/second-half sampling.	Quarter core duplicate sampling will be 1-2% of total sampling.			
	Whether sample sizes are appropriate to the grain size of the material being sampled.	Sample sizes are considered appropriate for the rock type, style of mineralisation (massive and disseminated sulphides), the thickness and consistency of the intersections, the sampling methodology and percent value assay ranges for the primary elements within the West Musgrave Project.			
Quality of assay data and laboratory tests	The nature, quality and appropriateness of the assaying and laboratory procedures used and whether the technique is considered partial or total.	The analytical techniques used fused bead XRF for base metals and all other major and trace elements of interest. Gold, Pt and Pd were determined by FA/AAS finish (40 gram). Mixed acid digest and ICP/MS finish for other elements of interest e.g. Ag, Mo.			
	For geophysical tools, spectrometers, handheld XRF instruments, etc, the parameters used in determining the analysis including instrument make and model, reading times, calibrations factors applied and their derivation, etc.	Hand held assay devices have not been reported.			
	Nature of quality control procedures adopted (eg standards, blanks, duplicates, external laboratory checks) and whether acceptable levels of accuracy (ie lack of bias) and precision have been established.	Sample preparation for fineness were carried by the laboratory as part of their internal procedures to ensure the grind size of 90% passing 75 micron was being attained. Laboratory QAQC involves the use of internal lab standards using certified reference material, blanks, splits and replicates as part of the inhouse procedures.			
		Certified reference materials, having a good range of values, are inserted blindly and randomly.			
		Repeat or duplicate analysis for samples will be reviewed.			
Verification of sampling and assaying	The verification of significant intersections by either independent or alternative company personnel.	Diamond Core has been viewed by contract geologist, consultants/technical experts and Cassini staff.			
	The use of twinned holes.	The reported drill hole has not been twinned.			
	Documentation of primary data, data entry procedures, data verification, data storage (physical and electronic) protocols.	Primary data collected for the West Musgrave Project using a set of standard Field Marshal templates on laptop computers using lookup codes. The information was sent to Geobase Australia for validation and compilation into a SQL database server.			
	Discuss any adjustment to assay data.	No assay data has been adjusted.			
Location of data points	Accuracy and quality of surveys used to locate drill holes (collar and down-hole surveys), trenches, mine workings and other locations used in Mineral Resource estimation.	Reported holes have been located with a Garmin hand-held GPS and are assumed to be accurate to ±5m. This is considered appropriate for exploration drill holes.			
		Downhole surveys were completed every 5m using			

		north-seeking gyroscopes after hole completion. Stated accuracy is $\pm 0.25^{\circ}$ in azimuth and $\pm 0.05^{\circ}$ in inclination.
	Specification of the grid system used.	The grid system for the West Musgraves Project is MGA_GDA95, Zone 52.
	Quality and adequacy of topographic control.	The tenement package exhibits subdued relief with undulating hills and topographic representation is sufficiently controlled.
Data spacing and distribution	Data spacing for reporting of Exploration Results.	The holes drilled were for exploration purposes and have not been drilled on a grid pattern. Drill hole spacing is considered appropriate for exploration purposes.
	Whether the data spacing and distribution is sufficient to establish the degree of geological and grade continuity appropriate for the Mineral Resource and Ore Reserve estimation procedure(s) and classifications applied.	Data continuity is not sufficient at the current time to estimate resources
	Whether sample compositing has been applied.	No compositing was applied.
Orientation of data in relation to geological structure	Whether the orientation of sampling achieves unbiased sampling of possible structures and the extent to which this is known, considering the deposit type.	The drill holes are drilled towards local grid north and south at -70° dip to intersect the mineralised zones at a close to perpendicular relationship for the bulk of the conductor.
	If the relationship between the drilling orientation and the orientation of key mineralised structures is considered to have introduced a sampling bias, this should be assessed and reported if material.	The orientation of drilling and key mineralised structure is not considered to have introduced sampling bias.
Sample security	The measures taken to ensure sample security.	Sample chain of custody is managed by Cassini. Samples for the West Musgraves Project are stored on site and delivered to Perth by recognised freight service and then to the assay laboratory by a Perth- based courier service. Whilst in storage the samples are kept in a locked yard.
Audits or reviews	The results of any audits or reviews of sampling techniques and data.	No reviews have been carried out to date.

Section 2: Reporting of Exploration Results (Criteria listed in the preceding section also apply to this section)

Criteria	JORC Code explanation	Commentary
Mineral tenement and land tenure status	Type, reference name/number, location and ownership including agreements or material issues with third parties such as joint ventures, partnerships, overriding royalties, native title interests, historical sites, wilderness or national park and environmental settings.	One Tree Hill is located within E69/1530. Through wholly owned subsidiary Wirraway Metals and Mining Pty Ltd, Cassini holds 30% of the leases comprising the West Musgrave Project (granted licences M69/0072, M69/0073, M69/0074, M69/0075, E69/1505, E69/1530, E69/2201, E69/2313, E69/3137, E69/3163, E69/3164, E69/3165, E69/3168, E69/3169) over which the previous operator retains a 2% NSR. OZ Minerals have earned 70% beneficial interest in the project having met the Stage 2 hurdle of their earn-in agreement. The tenement sits within Crown Reserve 17614.
	The security of the tenure held at the time of reporting along with any known impediments to obtaining a licence to operate in the area.	All tenements are in good standing and have an existing Aboriginal Heritage Access Agreements in place. No Mining Agreement has been negotiated.
Exploration done by other parties	Acknowledgment and appraisal of exploration by other parties.	Previous exploration has been conducted by BHP Billiton and WMC. The work completed by BHP Billiton and WMC is considered by Cassini to be of a high standard.
Geology	Deposit type, geological setting and style of mineralisation.	The project lies within the West Musgrave Province of Western Australia, which is part of an extensive

Criteria	JORC Code explanation	Commentary
		Mesoproterozoic orogenic belt. The Nebo-Babel and Succoth deposits lie within mafic intrusions of the Giles Complex (1068Ma) that has intruded into amphibolite facies orthogneiss country rock. Mineralisation is hosted within tubular chonolithic gabbronorite bodies and are expressed primarily as broad zones of disseminated sulphide and comagmatic or potentially remobilised accumulations of stronger mineralised, matrix to massive sulphides.
Drill hole Information	A summary of all information material to the understanding of the exploration results including a tabulation of the following information for all Material drill holes:	Collar information for CZD0099 is published in the body of the report.
	<ul> <li>easting and northing of the drill hole collar</li> <li>elevation or RL (Reduced Level – elevation above sea level in metres) of the drill hole collar</li> <li>dip and azimuth of the hole</li> <li>down hole length and interception depth</li> <li>hole length.</li> </ul>	
	If the exclusion of this information is justified on the basis that the information is not Material and this exclusion does not detract from the understanding of the report, the Competent Person should clearly explain why this is the case.	Not applicable, all information is included.
Data aggregation methods	In reporting Exploration Results, weighting averaging techniques, maximum and/or minimum grade truncations (eg cutting of high grades) and cut-off grades are usually Material and should be stated.	Weighted averages for One Tree Hill mineralisation were calculated using parameters of a 0.25% Ni or Cu lower cut-off, no minimum reporting length, 6m maximum length of consecutive internal waste and the minimum grade for the final composite of 0.25% Ni or Cu.
	Where aggregate intercepts incorporate short lengths of high grade results and longer lengths of low grade results, the procedure used for such aggregation should be stated and some typical examples of such aggregations should be shown in detail.	Short lengths of high grade results use either a nominal 1% Ni or Cu lower cut-off or a geological boundary such as a massive sulphide interval, no minimum reporting length and 2m maximum interval dilution and the minimum grade of the final composite of 1% Ni or Cu
	The assumptions used for any reporting of metal equivalent values should be clearly stated.	Metal equivalent values are not reported.
Relationship between mineralisation widths and intercept lengths	These relationships are particularly important in the reporting of Exploration Results. If the geometry of the mineralisation with respect to the drill hole angle is known, its nature should be reported. If it is not known and only the down hole lengths are reported, there should be a clear statement to this effect (eg 'down hole length, true width not known').	Mineralisation at One Tree Hill is poorly defined and orientations are approximate. Mineralisation is generally intersected obliquely to true-width and approximations have been made based on geological interpretations.
Diagrams	Appropriate maps and sections (with scales) and tabulations of intercepts should be included for any significant discovery being reported These should include, but not be limited to a plan view of drill hole collar locations and appropriate sectional views.	Refer to Figures in body of text.
Balanced reporting	Where comprehensive reporting of all Exploration Results is not practicable, representative reporting of both low and high grades and/or widths should be practiced to avoid misleading reporting of Exploration Results.	All results have been reported
Other substantive exploration data	Other exploration data, if meaningful and material, should be reported including (but not limited to): geological observations; geophysical survey results; geochemical survey results; bulk samples – size and method of treatment; metallurgical test	All relevant exploration data is shown on figures, in text and Annexure 1.

Criteria	JORC Code explanation	Commentary		
	results; bulk density, groundwater, geotechnical and rock characteristics; potential deleterious or contaminating substances.			
Further work	The nature and scale of planned further work (eg tests for lateral extensions or depth extensions or large-scale step-out drilling). Diagrams clearly highlighting the areas of possible extensions, including the main geological interpretations and future drilling areas, provided this information is not commercially sensitive.	Cassini and its partner OZ Minerals are currently undertaking pre-feasibility study (PFS) work at the West Musgrave Project. Further resource definition drilling is likely to be conducted during a PFS in conjunction with regional exploration programs including reconnaissance drilling and geophysics. All relevant diagrams and inferences have been illustrated in this report.		